Chapter NR 11

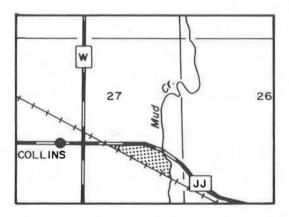
CLOSED AREAS

N	R 11	1.01	Waterfowl closed area (p. 161)	NR	11.05	Migratory bird closed area;
N	R 11	1.011	Waterfowl closed area: distur-			trapping permitted (p. 185)
-			bance prohibited (p. 162)	NR	11.06	Lake closed area; trapping per-
N	R 11	1.02	Waterfowl closed areas except		2000	mitted (p. 186)
			gun deer and special goose	NR	11.07	Waterfowl retrieving zone (p.
			hunting (p. 162)			187)
N	R 11	1.03	Waterfowl closed area (p. 167)	NR	11.08	Sharp-tailed grouse closed area
N	R 11	1.031	Waterfowl closed area; trapping			(p. 188)
100			permitted (p. 168)	NR	11.09	Beaver/otter closed area (p.
N	R 11	1.04	Waterfowl closed areas; gun		20002	189)
			deer hunting permitted (p. 181)	NR	11.10	Fisher/marten closed area (p.
N	R 11	0.041	Waterfowl closed area; trapping			191)
10	., .,		and gun deer hunting permitted	NR	11.11	Deer closed area; trapping per-
			(p. 184)	17.14	****	mitted (p. 194)
N	D 11	049	Waterfowl closed area; trapping	ND	11.12	State trail closed areas (p. 194)
L	IC II	1.042				
			and deer hunting permitted (p.	NR	11.13	Public lands closed area (p. 195)
			185)	NR	11.14	Pheasant closed area (p. 196)

Note: Chapter NR 11 as it existed on October 31, 1982 was repealed and a new chapter NR 11 was created effective November 1, 1982.

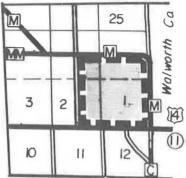
NR 11.01 Waterfowl closed area. A closed season is established in the following areas as posted with department signs. No person may hunt or trap any species of wild animal thereon during the open seasons on waterfowl established in s. NR 10.01. Legally killed or crippled game may be retrieved by dog or hand.

(1) Manitowoc county. (a) Collins marsh. Township 19 north, range 21 east, town of Rockland.



NR 11

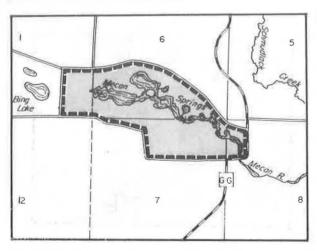
(2) ROCK COUNTY. (a) Rock county goose area. Township 2 north, range 14 east, town of Bradford and township 3 north, range 14 east, town of Johnstown.



History: Cr. Register, October, 1982, No. 322, eff. 11-1-82; am. (2) (a), Register, September, 1983, No. 333, eff. 10-1-83; r. (3), Register, September, 1984, No. 345, eff. 10-1-84; renum. (1) to be NR 11.02 (1), Register, August, 1986, No. 368, eff. 9-1-86; cr. (1), Register, July, 1989, No. 403, eff. 8-1-89.

NR 11.011 Waterfowl closed area: disturbance prohibited. A closed season is established in the following areas posted with department signs. No person may hunt or trap any species of wild animal or disturb waterfowl thereon from October 1 through December 31. Legally killed or crippled game may be retrieved by dog or hand.

(1) WAUSHARA COUNTY. (a) Mecan Springs. Township 18 north, range 9 east, towns of Richford and Coloma.



History: Cr. Register, September, 1984, No. 345, eff. 10-1-84.

(1) GREEN COUNTY. (a) Sugar River state trail.



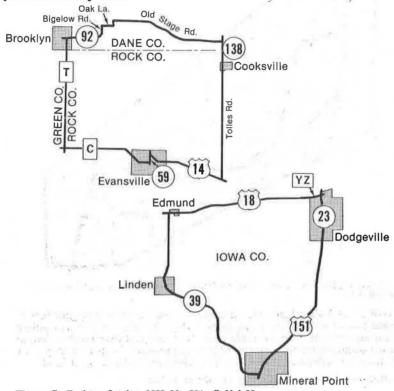
History: Cr. Register, October, 1982, No. 322, eff. 11-1-82; am. Register, March, 1984, No. 339, eff. 4-1-84.

NR 11.13 Public lands closed area. A closed season is established in areas posted with department signs within the exterior limits of public hunting grounds, state wildlife areas and other state-owned or leased lands administered for game management purposes. No person may hunt or trap any species of wild animals on these grounds, areas or lands.

History: Cr. Register, October, 1982, No. 322, eff. 11-1-82.

194-2 $_{\rm NR\ 11}$ WISCONSIN ADMINISTRATIVE CODE

NR 11.14 Pheasant closed area. A closed season is established in the following areas as posted with department signs and no person may hunt pheasants at any time.



History: Cr. Register, October, 1988, No. 394, eff. 11-1-88.