Chapter NR 10

GAME AND HUNTING

- NR 10.001 Definitions (p. 95)
- NR 10.01 Open and closed seasons (p. 98)
- Protected wild animals (p. 113) NR 10.02
- Birds causing depredation (p. NR 10.03 114)
- Unprotected wild animals (p. NR 10.04 114)
- NR 10.05 Highways (p. 114)
- NR 10.06
- Hunting hours (p. 115) General hunting (p. 119) NR 10.07
- NR 10.08 Possession of game (p. 121)
- Guns, ammunition and other devices (p. 121) NR 10.09 Deer and bear hunting (p. 122) NR 10.10
- NR 10.101 Bear hunting (p. 123)
- NR 10.102 Bear hunting permits (p. 124)
- NR 10.103 Deer hunting permits NR 10.104 Deer hunting nermits
- Deer hunting permits (p. 126)
- NR 10.105 Transportation of deer and bear
- (p. 129) NR 10.106 Recording deer and bear (p. 129)
- NR 10.117 Deer season modification (p. 130)
- NR 10.12 Migratory game bird hunting (p. 131)

- NR 10.125 Canada goose hunting (p. 134)
- NR 10.13 Furbearing animals: (p. 137) NR 10.145 Recording of bobcat (p. 139)
- Horicon national wildlife refuge NR 10.15 (p. 140)
- NR 10.16 Necedah national wildlife refuge, Juneau county (p. 141) NR 10.22 Sandhill wildlife demonstration
- area, Wood county (p. 142)
- NR 10.23 Grand river experimental hunting area (p. 144)
- NR 10.24 Bong state recreation area hunting zone (p. 145)
- NR 10.25 Wild turkey hunting (p. 148)
- NR 10.27 NR 10.28 State park deer hunting (p. 149)
 - Deer management units (p. 150)
- NR 10.29 Wild turkey hunting zones (p.
- 152) NR 10.30 Black bear hunting zones (p.
- 153) NR 10.31 Canada goose zones (p. 154) management
- NR 10.32 Migratory game bird hunting zones (p. 159)

(ss. 29.085 and 29.174, Stats.)

NR 10.001 Definitions. (1) "Antlerless deer" means any deer without antlers or with an antler less than 3 inches in length.

(1h) "Accompanied by", for the purposes of s. 29.227, Stats., means within sight and voice contact, without the aid of any mechanical or electronic amplifying device other than a hearing aid.

(1m) "Assisting", for the purpose of bear hunting, means helping a bear harvest permittee hunt a bear by handling dogs, tracking, trailing or locating the bear, or otherwise aiding while with the permittee or baiting.

(2) For the purposes of this chapter, "bait" means honey and any solid or nonliquid material attractive to wildlife.

(3) "Bearded turkey" means a turkey with a bristle-like appendage protruding from the upper part of the breast.

(3m) "Black bear hunting zone" means a zone established in s. NR 10.30.

(3s) "Blind", for the purpose of goose hunting in zones established in s. NR 10.31, means any framed enclosure or pit not more than 15 feet in its greatest dimension and camouflaged to provide concealment to hunters.

(4) "Bow" means any bow, drawn and held by and through the effort of the person releasing it, but does not include crossbow.

(5) "Buck deer" means any deer with an antler not less than 3 inches in length.

Register, January, 1989, No. 397



WISCONSIN ADMINISTRATIVE CODE

NR 10

(5m) "Canada goose management zones" means those established in s. (5m) NR 10.31.

(6) "Crossbow" means any device using a bow which, once drawn, is held solely by means other than the effort of the person firing it.

(6m) "Current validated deer carcass tag", for purposes of s. 29.40 (2), Stats., means an unused tag of the current year validated according to the requirements of s. NR 10.103 (2).

(7) "Daily bag limit" means the maximum number of a game species which may be reduced to a person's possession in one day.

(7m) "Deer management unit" means a zone established in s. NR 10.28.

(8) "Department" means the department of natural resources.

(9) For the purposes of ss. 29.224 (2), 29.56, 29.565 (2), 29.57 (4) and 350.06, Stats., "enclosed within a carrying case" for firearms means completely contained in a gun case expressly made for that purpose which is fully enclosed by being zipped, snapped, buckled, tied, or otherwise fastened, with no portion of the firearm exposed.

Note: Subsection (9) does not remove the requirement of ss. 29. 224 and 350.06, Stats., to enclose bows or crossbows in carrying cases. The rule does not apply to bows or crossbows only because the natural resources board recognizes that certain designed bow cases may allow portions of the bow, for instance the handle, to be exposed and yet still render the bow inoperable.

(9m) For the purpose of administering the Canada goose hunting permit system, "Exterior goose management zone" or the "Exterior zone" means all that part of the state outside of the Collins, Horicon, Pine Island and Theresa goose management zones described in s. NR 10.31, and includes the Mississippi River, Brown County, Burnett County, New Auburn and Rock Prairie zones which shall be treated as separate management zones for other purposes.

(10) "Firearm season" means an open season for hunting with any of the following firearms loaded with a single slug or ball: rifle, muzzle-loader, shotgun or handgun for deer hunting described in s. NR 10.09 (1) (c) 1. c..

(13) "Liquid" means a substance, neither solid or gaseous, that flows freely and takes the shape of its container at a temperature of 70° F.

(14) "Liquid scent" means any nonsolid material except honey.

(15) "Migratory game birds" means any bird which is migratory and on which an open season has been prescribed in this chapter and belonging to one of the following families:

(a) Anatidae (wild ducks, geese and brant),

(b) Rallidae (rails, coots and gallinules),

(c) Scolopacidae (woodcock and Wilson's snipe (jacksnipe)).

(16) "Molest" means any activity which results in physical damage or destruction of an object.

(17) For the purpose of hunting deer and bear, "muzzle-loader" means any smoothbore muzzle-loading firearm of not less than .45 caliber and Register, January, 1989, No. 397

96

energ. am eff. 9/15/89

any rifled muzzle-loading firearm of not less than .40 caliber, discharged from the shoulder.

(18) For the purpose of hunting wild animals other than deer and bear, "muzzle-loader" means any caliber of any muzzle-loading firearm discharged from the shoulder.

(19) "Nontoxic shot" means steel shot and copper or nickel plated steel shot with the plating not exceeding .0002 inches or 1% or less of shot by weight.

(19m) "Openly exposed" means to view by a person in a passing vehicle.

(20) "Open water" means any water beyond a natural growth of vegetation rooted to the bottom and extending above the water surface of such height as to offer whole or partial concealment for the hunter. Dead stumps and dead trees in water do not constitute a natural growth of vegetation.

(21) "Permanent abode" means a person's principal or ordinary home or dwelling place as distinguished from a temporary abode.

(22) "Possession limit" means the maximum number of a game species which may be reduced to a person's possession in 2 days or more.

(23)"Preservation facility" means any permanent abode, cold storage facility, locker plant, taxidermy establishment, hunting club or place of business which receives or possesses any game belonging to another person for the purposes of picking, cleaning, freezing, processing, storage or shipment.

(23m) "Shotgun" means a smoothbore barrelled firearm designed to shoot pellets. Rifled shotgun barrels of at least 18" in length are considered to be shotguns for the purpose of hunting deer if they fire a single projectile and are of the following gauges: 10, 12, 16, 20, 28.

(24) "Shotgun season" means an open season for hunting with any of the following firearms, as provided in s. NR 10.09, loaded with a single slug or ball:

(a) For hunting deer, muzzle-loader, shotgun and handgun; or

(b) For hunting other game, muzzle-loader or shotgun.

(25) "Sight exposed bait" means any bait which can be seen from above the bait.

emerg cr. (258) 10-16-89

(25m) "Tag authorized for use on the type of deer killed", for purposes of s. 29.40 (2), Stats., means a tag issued to the hunter killing the deer or an individual satisfying the provisions of s. 29.405, Stats., which, based on the approvals of the person tagging the deer, is valid for the type of deer killed.

(26) "Temporary abode" means a transient place of abode or dwelling such as a hunting club, or any clubhouse, cabin, tent, or trailer used as a hunting club, or any hotel, motel or roominghouse used during a hunting trip.

(27) "Unforked antler" means a polished antler consisting of a single spike without branches or times.

Register, January, 1989, No. 397



(29) "Water set" means any trap which is set or staked in such a manner as to permit the trap or trapped animal to reach water at any point.

(30) "Waterfowl" means any migratory game bird of the family Anatidae including wild ducks, geese and brant.

(31) "Wild turkey hunting zone" means a zone established in s. NR 10.29.

History: Cr. Register, October, 1975, No. 238, eff. 11-1-75; cr. (2), Register, May, 1977, No. 257, eff. 6-1-77; cr. (3) to (5), Register, February, 1978, No. 266, eff. 3-1-78; cr. (6) and (7), Register May, 1978, No. 269, eff. 6-1-78; renum: 10.07 (1) (c) to be (8) and (9), Register, August, 1978, No. 272, eff. 9-1-78; cr. (10) to (16), Register, August, 1979, No. 284, eff. 9-1-79; cr. (17), Register, September, 1979, No. 285, eff. 10-1-79; emerg. cr. (18), eff. 9-12-81; cr. (18), (19) and (20), Register, March, 1982, No. 315, eff. 4-1-82; an. (11), Register, April, 1982, No. 316, eff. 5-1-82; cr. (22), Register, September, 1982, No. 321, eff. 10-1-82; cr. (21), Register, October, 1982, No. 322, eff. 11-1-82; cr. (23), Register, November, 1982, No. 323, eff. 12-1-82; cr. (24), Register, May, 1983, No. 329, eff. 6-1-83; cr. (25), Register, September, 1983, No. 333, eff. 10-1-83; cr. (26) and (27), Register, October, 1984, No. 346, eff. 11-1-84; (20), (30), (15), (14), (12), (4), (6), (16), (10), (24), (17), (18), (7), (22), (29), (28), (11), (9), (27), (3), (25), (13), (5) and (1) and r. and recr. (7) and (22), er. (21), Register, June, 1986, No. 366, eff. 7-1-86; r. (28), Register, January, 1987, No. 373, eff. 2-1-87; emerg. am. (19), eff. 9-25-87; r. and recr. (24), Register, Joucaber, 1986, No. 382, eff. 1-85; renum, 1987, No. 382, eff. 1-1-88; am. (24), Register, June, 1986, No. 366, eff. 7-1-86; r. (28), Register, January, 1987, No. 373, eff. 2-1-87; emerg. am. (19), eff. 9-25-87; r. and recr. (24), Register, Joucaber, 1986, No. 386, eff. 7-1-86; r. (28), Register, January, 1987, No. 373, eff. 2-1-87; emerg. am. (19), Register, December, 1987, No. 382, eff. 1-1-88; am. (24), Register, June, 1986, No. 394, eff. 11-1-88; cr. (3m), (3s), (5m), (7m), (9m) and (31), r. (11), Register, July, 1988, No. 394, eff. 11-1-88; cr. (1h), (6m), (23m) and (25m), Register, October, 1988, No. 394, eff. 11-1-88.

NR 10.01 Open and closed seasons. A closed season is established yearround for each species of wild animal named in this section, except during the specified open season. Seasons open to legal hunting and trapping apply to the entire locality described, except as otherwise provided in chs. NR 11 and 15. Whenever open and closed season areas are defined by highways, the boundary shall be the highway center line. No person may hunt, take, catch or kill any animal specified in this section except during the specified open season.

98

(1) MIGRATORY GAME BIRDS.

Kind of animal	Locality	Open season (all dates inclusive)	Daily bag limit	Possession limit
(a) Canvasback duck	Entire state	Closed	None	None
(b) All species of wild duck and mergansers ex- cept as estab- lished in pars. (a) and (c)	Entire state	As established by zone	3 ducks to include not more than 2 mallards of which only one may be a hen mallard, one redhead, one black duck, 2 wood ducks and one pintail es- tablished in par. (c); 5 mergansers to in- clude no more than one hooded mergan- ser.	
	South zone as es- tablished in s. NR 10.32	Oct. 8 at 12:00 nooon - Oct. 11; Oct. 19-Nov. 13		
	North zone as es- tablished in s. NR 10.32	Oct. 8 at 12:00 noon - Nov. 6		
(c) Pintail duck	Entire state	Oct. 8 at 12:00 noon-Oct. 11	One pintail of ei- ther sex as part of the daily bag limit established in par. (b).	Double the daily bag limit through the entire open season, except opening day when it is the same as the daily bag limit.
	South zone as es- tablished in s. NR 10.32	Nov. 7-13	One drake pintail as part of the daily bag limit es- tablished in par. (b).	Double the daily bag limit through the entire open season, except opening day when it is the same as the daily bag limit.
	North zone as es- tablished in s. NR 10.32	Oct. 31-Nov.6	One drake pintail as part of the daily bag limit es- tablished in par. (b).	Double the daily bag limit through the entire open season, except opening day when it is the same as the daily bag limit.
d) Coot and gallinules	Entire state	Concurrent with the open season for ducks as estab- lished in par. (b)	15	30
e) Sora and Vir- ginia rails	Entire state	Concurrent with the open season for ducks as estab- lished in par. (b)	25	25
f) 1. Snipe	Entire state	Concurrent with the opening season for ducks as estab- lished in par. (b)		16

Register, January, 1989, No. 397

99

WISCONSIN ADMINISTRATIVE CODE

	Kind of animal	Locality	Open season (all dates inclusive)	Daily bag limit	Possession limit		
	2. Woodcock	Entire state	Beginning on the Saturday nearest Sept. 15 and con- tinuing for 65 con- secutive days	5	10		
amerg. am. 3. 1-26-39	(g) Geese. 1. Can- ada geese and its subspecies	a. All that part of the exterior zone lying north of the highway bounda- ries established in s. NR 10.32 except for the zones de- scribed in subpars. be.	Oct. 8 at 12:00 noon - Nov. 11	1	2		
	¢	b. Mississippi river zone north of a line extending from the Chip- pewa river's center line	Oct. 8 at 12:00 noon-Nov. 11 and Nov. 19; Nov. 20-Dec. 23	1 2	2 4		
		c. Burnett county zone	None	None	None		
		d. New Auburn zone	None	None	None		
		e. Brown county zone	Oct. 8 at 12:00 noon-Nov. 11; Dec. 1-31	1 2	2		
0m 1	eng. gran 99]-26-99	f. All that part of the exterior zone lying south of the highway boundary established in s. NR 10.32 except for the zones de- scribed in subpars. gk.	Oct. 8 at 12:00 noon - Oct. 11; Oct. 19-Nov. 18	1	2 2		
		g. Horicon zone	Four permit periods Oct. 1-Oct. 7 and Oct. 8 at noon-Oct. 21; Oct. 8 at noon- Oct. 30; Oct. 22-Nov. 18	1 1 1	The possession limit is restricted by a season limit corresponding to the number of car- cass tags issued.		
			Nov. 28-Dec. 18	2	The possession limit is restricted by a season limit corresponding to the number of car-		
		h. Collins and Pine Island zones	Three permit peri- ods: Oct. 1-Oct. 7 and Oct. 8 at 12:00 noon-Oct. 9; Oct. 10-23; Oct. 24-Nov. 9	1 1 1	cass tags issued. The possession limit is restricted by a season limit of 4		

Register, January, 1989, No. 397

Kind of animal	Locality	Open season (all dates inclusive)	Daily bag limit	Possession limit		
	i. Theresa zone	Oct. 1-Oct. 7 and Oct. 8 at 12:00 noon - Nov. 19 or until registered harvest reaches 3,000, whichever occurs first	Limited to one goose per 5-day period	The possession and season limits are 4.		
	j. Rock Prairie zone	Oct. 8 - at 12:00 noon - Oct 11; Oct. 19 - Dec.11	1 1	2 2		
	k. Mississippi river zone south of a line extending from the Chip- pewa river's center line	Oct. 8 at 12:00 noon - Oct. 11; Oct. 19 - Nov. 19 Nov. 20 - Dec. 23	1 1 2	2 2 4		
2. All other spe- cies	Entire state	Concurrent with the wild duck sea- sons established in par. (b) and Can- ada goose seasons established in par. (g)	A total of 5 in- cluding 2 white- fronted geese and not more than the established daily limit for Canada geese or its subspe- cies during the open season on Canada geese	A total of 10 in- cluding 4 white- fronted geese and not more than the established posses- sion or season limit on Canada geese or its subspe- cies during the open season on Canada geese		

DEPARTMENT OF NATURAL RESOURCES

Note: Migratory bird rules, including seasons, limits, hours and areas where authorized, are established by emergency rule procedure in September of each year. The emergency rules will be published in their entirety in the official state newspaper and published in summary form in the current year migratory bird regulation pamphlet. Copies of the emergency rules may be obtained by contacting: State of Wisconsin Department of Natural Resources, Bureau of Wildlife Management, P.O. Box 7921, Madison, Wisconsin 53707.

(u) *Falconry special season*. Any person possessing a valid falconry permit and hunting license shall be restricted to the following migratory game bird seasons: 101

WISCONSIN ADMINISTRATIVE CODE

	1446 10							
]	Kind of animal	Locality		eason (all nclusive)	Daily bag li	mit Possession li	mit	
1.	All species of wild duck ex- cept as pro- vided in par. (a), mergan- sers and coots	wild duck ex-first s zept as pro-tablis vided in par. 10.01 (a), mergan-12:00 sers and coots conti		ng on the ion day es- i in s. NR) (b) at on and ng for 107 ive days	8	6		
2.	Gallinules, Sora rail, Vir- ginia rail, com- mon snipe and woodcock	Entire state S	Sept. 1-I	Dec. 16	3	6	6	
	(2) GAME BIR	RDS						
		animal and locality			on (all dates usive)	Limit		
(a)	Ruffed grouse (p	artridge)						
1.	beginning at the and the west be then east on hi with U.S. highw highway 45 to it way 10, then east	Wisconsin lying south c 2 junction of state high oundary of St. Croix c ighway 64 to its inter way 45, then southeast ts intersection with U.S st on highway 10 and c unction with the east bo	way 64 county, section erly on 5. high- ontinu-			Daily bag 5; possession 10		
2.	Remainder of the state					Daily bag 5; 10 possession		
(b)) Sharp-tailed grou	use						
1.	beginning at the and the west bo along highway highway 13, then junction with s along highway 2	Wisconsin lying north of e junction of state high undary of the state, th 64 to its junction wit n south along highway 1 state highway 29, the 29 ending in the city of he areas described in su	way 64 en east h state 13 to its en east f Green			Daily bag 1; possession 2		
2.	Closed areas est	ablished in s. NR 11.08	8	None		None		
3.	beginning at the 70 and county highway ing's Rapids Rc Rapids Road to way W, then we junction with Pr Price Lakes Ro highway 70, the	All that part of Price county enclosed by a lim- beginning at the intersection of state highway '0 and county highway F, then south oi oounty highway F to its junction with Flem ng's Rapids Road, then south on Fleming' Lapids Road to its junction with county high vay W, then west on county highway W to it unction with Price Lakes Road, then north on 'rice Lakes Road to its junction with stat ighway 70, then east on state highway 70 to he point of beginning		None		None		
4.	Remainder of th	ne state		None	None			

c. Permit success rates used to compute the number of permits to be issued for each quota shall be those calculated by the department from annual fisher season harvest reports.

The success rate formula is:

Success rate = <u>Number of fisher harvested</u> Number of permits issued

The permit number formula is:

 $\begin{array}{l} Permit \ number = \ \underline{Quota \ fisher \ to \ be \ harvested} \\ \hline Trapper \ success \ rate \end{array}$

d. The overwinter population goal for each management zone is one fisher per 4 square miles of fisher range.

3. Tagging procedure. a. Each person shall immediately upon possessing a fisher or an otter, attach and lock a valid tag, issued by the department, through the opening of the mouth to the opening of the eye, immediately beneath the skin.

b. No person may have a fisher or an otter pelt in possession or under control unless the person trapping the animal attaches the tag as required by this subdivision.

c. The tag shall remain attached to the pelt until removed by a fur dresser or taxidermist at time of preparation.

4. Fisher exhibition. Unless otherwise authorized by the department, each person who has trapped a fisher shall exhibit the pelt separated from the carcass along with the carcass to an authorized department representative in the county in which the animal was trapped, or in an adjoining county, no later than 5 days after the close of the fisher season. The fisher carcass shall be retained by the department.

5. Otter exhibition. Each person who has trapped an otter shall exhibit each pelt to an authorized department representative in the county in which the animal was trapped, or in an adjoining county, but within the area open to otter trapping, no later than 5 days after the close of the otter season.

6. Registration. The department shall inspect the pelt, attach and lock a registration tag to the head of all lawfully taken and possessed fisher and otter.

7. Possession and transfer restrictions. No person may:

a. Possess raw fisher or otter pelts later than 5 days after the close of the fisher and otter seasons to the opening date of the following fisher and otter seasons without a registration tag attached and locked to the head of the animal.

b. Transfer, give, trade, sell or purchase any fisher or otter pelt without a registration tag being attached and locked to the head of the pelt.

8. Fisher or bobcat intended for mounting. Persons exhibiting fisher under subd. 4. or bobcat under s. NR 10.145 (3) who intend to have the fisher or bobcat mounted by a taxidermist may exhibit the fisher or bobcat to the department for registration in whole carcass condition without

Register, January, 1990, No. 409



113

114

separating the pelt and need not surrender the skinned carcass to the department until after the taxidermist has separated the pelt.

History: 1-2-56; am. (3) (g), Register, August, 1985, No. 356, eff. 9-1-85; r. and recr. (in-tro.), (1) (n), (2) (b), (3) (d) 2. c. and (3) (e) 7., am. (2) (f) 1. and 2., (3) (e) 2. intro. and d. and 9. e., Register September, 1985, No. 357, eff. 10-1-85; emerg. r. and recr. (1) (g) 1.a., cr. (1) (g) 1.a., m, eff. 10-19-85; r. and recr. (4) (a) 4., am. (2) (f), Register, January, 1986, No. 361, eff. 21-86, except (4) (a) 4. eff. 3-1-86; r. and recr. (1) (b), (g), (1) 2. b. and 5., (tm) 3., am. (1) (u) 1., Register, April, 1986, No. 364, eff. 5-1-86; r. and recr. (3) (g), Register, June, 1986, No. 366, eff. 7-1-86; am. (1) (1) 2. and 3. b., (3) (e) (intro.) and (4) (e) 4., r. and recr. (3) (e) 2. and 6., (3) (em) and (4) (e) 1. b., r. (4) (d) 3. to 5., Register, August, 1986, No. 368, eff. 9-1-86; emerg. r. and recr. (1) (a), (b), (g), (1) 2. b. and 5., (tm) 3. and (u) 1., cr. (1) (e) 3. c., eff. 9-12-86; and recr. (3) (e) intro. and 1. to 6., am. (3) (e) 9. e. and (4) (e) 2. intro., Register, October, 1986, No. 370, eff. 11-1-86; r. and recr. (1) (a), (b), (g), (1) 2. b. and 5., (tm) 3., (u) 1., cr. (1) (1) 3. c., Register, January, 1987, No. 373, eff. 2-1-87; am. (2) (f) 1. and r. and recr. (2) (f) 2., Register, Foruary, 1987, No. 374, eff. 3-1-87; cr. (4) (e) 8., Register, March, 1987, No. 375, eff. 4-1-87; rr. (1) (a), r. and recr. (3) (g) and (4) (c), Register, July, No. 379, eff. 8-1-87; emerg. r. (1) (a), r. and recr. (1) (b), (c) 2., (g), (1) 2. b. and 5., (tm) 2. and 4., (u) 1., eff. 9-25-87; am. (2) (f) 1. and 2., (3) (e) 9. e., r. and recr. (1) (b), (c) 2., (g), (1) 2. b., and ergister, Junary, 1988, No. 382, eff. 11-1-87; rr. (1) (a), r. and recr. (2) (b) 2., Register, January, 1988, No. 384, eff. 1-1-88; r. and recr. (2) (f) 2., Register, January, 1988, No. 382, eff. 11-1-87; rr. (1) (a), r. and recr. (2) (b) 2., Register, July, 1988, No. 391, eff. 8-1-87; ender ender

Note: For a complete history of s. NR 10.01 from 1-2-56 through 11-30-73 see the history note following s. NR 10.01 published in November 1973, Register. For a complete history of s. NR 10.01 from 12-1-73 through 7-31-85 see the history note following s. NR 10.01 published in the July, 1985 Register.

NR 10.02 Protected wild animals. The following wild animals are designated protected. No person may take, attempt to take, transport or possess any protected wild animal at any time unless expressly authorized by the department.

(1) Cougar, badger, moose, elk, wolverine and flying squirrel.

(2) Endangered or threatened species listed in ch. NR 27.

(3) White deer (monocolored).

(4) Woodchuck except as provided in s. 29.24, Stats.

(5) Prairie chicken, Canada spruce grouse (spruce hen), mourning doves, swans, cranes, bitterns, plovers, kingfishers, cormorants, herons, sandpipers and grebes.

(6) Eagles, hawks, falcons, and owls except as provided in ch. NR 18.

(7) Hen pheasants except as expressly provided in this chapter.

(8) Any other wild bird not specified in this chapter.

History: 1-2-56; am. (2), Register, August, 1956, No. 8, eff. 9-1-56; am. (1), Register, August, 1957, No. 20, eff. 9-1-57; am. (1) and (2), Register, August, 1958, No. 32, eff. 9-1-58; am. (1) emerg. eff. 9-20-58; am. (1), Register, August, 1959, No. 44, eff. 9-1-59; am. (2), cr. (3), Register, Sptember, 1965, No. 117, eff. 10-1-65; am. (2), Register, March, 1966, No. 123, eff. 4-1-66; am. (1), Register, August, 1967, No. 140, eff. 9-1-67; renum. to be NR 10.02; am. (2), Register, June, 1970, No. 174, eff. 7-1-70; am. (1), Register, September, 1972, No. 201, eff. 10-1-72; r. (3), Register, December, 1977, No. 264, eff. 1-1-78; r. and recr. Register, August, 1979, No. 284, eff. 9-1-79; am. (1), Register, September, 1983, No. 333, eff. 10-1-83; am. (1), Register, September, 1973, No. 284, eff. 9-1-79; am. (1), Register, September, 1974, No. 284, eff. 9-1-79; am. (1), Register, September, 1983, No. 333, eff. 10-1-83; am. (1), Register, September, 1983, No. 333, eff. 10-1-83; am. (1), Register, September, 1983, No. 333, eff. 10-1-83; am. (1), Register, September, 1983, No. 333, eff. 10-1-83; am. (1), Register, September, 1983, No. 333, eff. 10-1-83; am. (1), Register, September, 1983, No. 333, eff. 10-1-83; am. (1), Register, September, 1983, No. 333, eff. 10-1-83; am. (1), Register, September, 1983, No. 333, eff. 10-1-83; am. (1), Register, September, 1983, No. 333, eff. 10-1-83; am. (1), Register, September, 1983, No. 333, eff. 10-1-83; am. (1), Register, September, 1983, No. 333, eff. 10-1-83; am. (1), Register, September, 1983, No. 333, eff. 10-1-83; am. (1), Register, September, 1983, No. 333, eff. 10-1-83; am. (1), Register, September, 1983, No. 333, eff. 10-1-83; am. (1), Register, September, 1983, No. 333, eff. 10-1-83; am. (1), Register, September, 1983, No. 333, eff. 10-1-83; am. (1), Register, September, 1983, No. 333, eff. 10-1-83; am. (1), Register, September, 1983, No. 333, eff. 10-1-83; am. (1), Register, September, 1983, No. 333, eff. 10-1-83; am. (1), Register, September, 1983, No. 333, eff. 10-1-

Register, January, 1990, No. 409

ter, July, 1985, No. 355, eff. 8-1-85; cr. (intro.) Register, September, 1985, No. 357, eff. 10-1-85.

NR 10.03 Birds causing depredation. (1) APPLICATION. The following named birds have been determined by the department to be birds committing depredation or about to commit depredation at all times to and upon ornamental or shade trees, agricultural crops, livestock or wildlife, and when concentrated in large numbers that they many constitute a health hazard or other nuisance:

(a) Red-winged blackbirds.

(b) Grackles.

(c) Crows.

(d) Cowbirds.

(2) PERMITS. Such birds may be taken at all times without need for either a federal or state permit.

(3) INSPECTION OF PREMISES. Any person taking such birds shall at all reasonable times, including during actual operation, permit any federal or state game law enforcement officer, free and unrestricted access on the premises over which such operations have been or are being conducted, and shall furnish promptly to such officer whatever information may be required about said operation.

(4) DISPOSITION. Birds killed pursuant to this subsection and their plumage shall not be sold or offered for sale.

History: 1-2-56; am. Register, August, 1956, No. 8, eff. 9-1-56; am. Register, August, 1966, No. 128, eff. 9-1-66; r. and recr., Register, August, 1967, No. 140, eff. 9-1-67; renum. to be NR 10.03; r. (1), Register, June, 1970, No. 174, eff. 7-1-70; r. and recr. Register, August, 1979, No. 284, eff. 9-1-79.

NR 10.04 Unprotected wild animals. The following wild animals are designated unprotected. No closed season, bag limit, size limit or possession limit applies to these animals.

Note: A valid hunting or trapping license must be obtained before taking any unprotected animal by a gun discharged from the shoulder, handgun, pellet gun, bow and arrow, falconry, steel-jawed traps, Conibear traps or live traps. A department approval is required before any unprotected animal may be taken by any means not specified in this paragraph.

(1) Opossum, skunk and weasel.

(2) Starlings, English sparrows, coturnix quail and chukar partridge.

(3) Any other wild animal not specified in this chapter.

History: 1-2-56; am. (1) Register, August, 1957, No. 20, eff. 9-1-57; am. (2), Register, August, 1958, No. 32, eff. 9-1-58; renum. to be NR 10.04; am. (1) and (2), Register, June, 1970, No. 174, eff. 7-1-70; am. (1), Register, August, 1972, No. 200, eff. 9-1-72; r. and recr. Register, No. 251, eff. 12-1-76; r. and recr. Register, August, 1979, No. 284, eff. 9-1-79; am. (1), Register, October, 1980, No. 298, eff. 11-1-80; cr. (intro.), Register, September, 1985, No. 357, eff. 10-1-85.

NR 10.05 Highways. (1) GENERAL HUNTING. No person may hunt within 50 feet of a roadway's center except as provided in s. 167.31, Stats.

Note: The exceptions provided by s. 167.31, Stats., allows any person to legally hunting small game with a muzzle-loading firearm or shotgun loaded with shotshells containing shot size BB or smaller if the roadway is surfaced with anything other than concrete or blacktop.

Register, October, 1989, No. 406

115

WISCONSIN ADMINISTRATIVE CODE

(2) WATERFOWL AND COOT HUNTING. It shall be unlawful to hunt waterfowl or coot from any public roads or railroads including the respective rights of-way along or within the area described as the Horicon zone in s. NR 10.31 (4).

History: 1-2-56; am. (1) and (2), Register, August, 1956, No. 8, eff. 9-1-56; am. (1) and (2), Register, August, 1957, No. 20, eff. 9-1-57; r. (1) and (2) and recr. (1), Register, August, 1958, No. 32, eff. 9-1-58; cr. (2), Register, September, 1960, No. 57, eff. 10-1-60; cr. (3), Register, August, 1963, No. 92, eff. 9-1-63; r. and recr. (2), Register, September, 1966, No. 129, eff. 9-1-66; emerg, am. (2), eff. 9-1-67; emerg, am. (2), eff. 9-30-68; emerg, am. (2), eff. 9-30-69; am. (2), Register, November, 1969, No. 167, eff. 12-1-69; renum. to be NR 10.05; cr. (4) and (5), Register, June, 1970, No. 174, eff. 7-1-70; emerg, am. (2), eff. 9-19-73; emerg, am. (2), eff. 9-24-75; am. (2), Register, May, 1976, No. 245, eff. 6-1-76; r. and recr. (1) am. (2) and r. (3), (4) and (5), Register, May, 1977, No. 257, eff. 6-1-77; am. (2), Register, February, 1978, No. 266, eff. 3-1-78; am. (1), Register, September, 1979, No. 285, eff. 10-1-79; am. (2), Register, July, 1989, No. 403, eff. 8-1-89.

NR 10.06 Hunting hours. (1) GENERAL HUNTING. All hunting hours, when specified in this chapter, mean Central Standard Time, and the daily opening (a.m.) and closing (p.m.) hours listed shall apply to the entire state.

(2) Hunting zones. (a) General. General hunting hour zones are established as follows:

Zone

A—all that part of the state lying east of $88^{\circ}-00'$ longitude. B—all that part of the state lying between $88^{\circ}-00'$ and $89^{\circ}-00'$ long. C—all that part of the state lying between $89^{\circ}-00'$ and $90^{\circ}-00'$ long. D—all that part of the state lying between $90^{\circ}-00'$ and $91^{\circ}-00'$ long. E—all that part of the state lying between $91^{\circ}-00'$ and $92^{\circ}-00'$ long. F—all that part of the state lying west of $92^{\circ}-00'$ longitude.

(b) General prohibition. Except as provided in subs. (4), (6), (7) and (8), no person may hunt or shoot any game species on which an open season is prescribed on any day during the open season before the a.m. times or after the p.m. times established in sub. (3).

(3) BIG AND SMALL GAME HUNTING. (a) *Formula*. The hunting hours for pursuing big game small game in Zone A are listed in par. (b). The hunting hours for other zones are obtained by adding minutes to the Zone A a.m. and p.m. columns as follows:

Zone - Adjustment

B - add 4 minutes.

- C add 8 minutes.
- D add 12 minutes.
- E add 16 minutes.
- F add 20 minutes.

Register, October, 1989, No. 406

116

(b) Big game and small game hunting hours (zone A Milwaukee; CST) - 30 minutes before sunrise through 15 minutes after sunset.

Jan.	т	'eb.	м	ar.	۵	pr.	M	lay	Se	ept.	0	et.	N	ov.	П	ec.	
	.M. A.M.	P.M.	A.M.	P.M.	A.M.	P.M.	A.M.	P.M.	A.M.	P.M.	A.M.	P.M.	A.M.	P.M.	A.M.	P.M.	
	:43 6:37	5:19	5:58	5:56	5:04	6:32	4:16	7:07	4:46	6:42	5:18	5:48	5:56	4:59	6:33	4:33	
	:44 6:36	5:20	5:56	5:57	5:03	6:34	4:15	7:08	4:47	6:40	5:20	5:47	5:57	4:58	6:34	4:33	
	:44 6:35	5:22	5:55	5:58	5:01	6:35	4:13	7:09	4:48	6:38	5:21	5:45	5:58	4:57	6:35	4:33	
	:45 6:34	5:23	5:53	5:59	4:59	6:36	4:12	7:10	4:49	6:37	5:22	5:43	5:59	4:55	6:36	4:33	
	:46 6:33	5:24	5:52	6:01	4:57	6:37	4:12	7:12	4:50	6:35	5:23	5:41	6:01	4:54	6:37	4:32	
	:40 0.35	5:26	5:50	6:02	4:56	6:38	4:09	7:12	4:51	6:33	5:24	5:40	6:02	4:53	6:38	4:32	
	:48 6:30	5:20	5:48	6:02	4:54	6:39	4:03	7:14	4:52	6:31	5:25	5:38	6:03	4:52	6:39	4:32	
		5:28	5:46	6:04	4:52	6:41	4:08	7:15	4:53	6:30	5:26	5:36	6:05	4:51	6:40	4:32	
		5:20	5:40	6:05	4:50	6:42	4:06	7:16	4:54	6:28	5:28	5:35	6:06	4:50	6:41	4:32	
		5:30	5:43	6:05	4:49	6:42	4:00	7:17	4:55	6:26	5:29	5:33	6:07	4:48	6:42	4:32	
	:52 6:26			6:07	4:49	6:43	4:04	7:18	4:55	6:24	5:30	5:31	6:08	4:40	6:42	4:32	
	:53 6:25 :54 6:24	5:32	5:41 5:40	6:08	4:47	6:44	4:03	7:19	4:58	6:23	5:31	5:30	6:10	4:46	6:43	4:32	
		5:34		6:10				7:20	4:59	6:23	5:32	5:28	6:11	4:40	6:44	4:32	
	:55 6:22	5:35	5:38		4:44	6:46	4:01		4:59	6:19	5:32	5:26	6:12	4:45	6:44	4:32	
	:56 6:21	5:36	5:36	6:11	4:42	6:48	4:00	7:21	5:00			5:26	6:12	4:44	6:45	4:33	
	:57 6:20	5:38	5:34	6:13	4:40	6:49	3:59	7:23		6:17	5:35				6:46		
	:58 6:18	5:39	5:33	6:14	4:39	6:50	3:58	7:24	5:02	6:15	5:36	5:23	6:15	4:43		4:33	
	:00 6:17	5:40	5:31	6:15	4:37	6:51	3:57	7:25	5:03	6:14	5:37	5:21	6:16	4:42	6:47	4:33	
	:01 6:15	5:42	5:29	6:16	4:36	6:52	3:56	7:26	5:04	6:12	5:38	5:20	6:17	4:41	6:48	4:34	
	:02 6:14	5:43	5:27	6:17	4:34	6:53	3:55	7:27	5:05	6:10	5:39	5:18	6:19	4:40	6:48	4:34	
	:03 6:12	5:44	5:26	6:19	4:32	6:54	3:54	7:28	5:06	6:08	5:41	5:17	6:20	4:39	6:49	4:34	
	:05 6:11	5:45	5:24	6:20	4:31	6:56	3:53	7:29	5:07	6:06	5:42	5:15	6:21	4:39	6:49	4:35	
	:06 6:09	5:47	5:22	6:21	4:29	6:57	3:52	7:30	5:08	6:05	5:43	5:13	6:22	4:38	6:50	4:35	
	:07 6:08	5:48	5:20	6:22	4:28	6:58	3:51	7:31	5:10	6:03	5:44	5:12	6:23	4:37	6:50	4:36	
	:09 6:06	5:49	5:18	6:23	4:26	6:59	3:51	7:32	5:11	6:01	5:46	5:10	6:25	4:37	6:51	4:37	
	:10 6:05	5:51	5:17	6:24	4:25	7:00	3:50	7:33	5:12	5:59	5:47	5:09	6:26	4:36	6:51	4:37	
	6:03	5:52	5:15	6:26	4:23	7:01	3:49	7:33	5:13	5:57	5:48	5:08	6:27	4:35	6:52	4:38	
	6:12 6:01	5:53	5:13	6:27	4:22	7:02	3:48	7:34	5:14	5:56	5:49	5:06	6:28	4:35	6:52	4:39	
	:14 6:00	5:54	5:11	6:28	4:20	7:04	3:48	7:35	5:15	5:54	5:51	5:05	6:29	4:34	6:52	4:39	
29 6:40 5	:15 5:59	5:55	5:10	6:29	4:19	7:05	3:47	7:36	5:16	5:52	5:52	5:03	6:30	4:34	6:52	4:40	
	:16		5:08	6:30	4:17	7:06	3:47	7:37	5:17	5:50	5:53	5:02	6:32	4:34	6:53	4:41	
31 6:38 5	:18		5:06	6:31			3:46	7:38			5:54	5:01			6:53	4:42	

Register, October, 1989, No. 406

DEPARTMENT OF NATURAL RESOURCES NR 10

117

(4) MIGRATORY GAME BIRD HUNTING. The hunting zones for pursuing migratory game birds is established in par. (a) and hunting hours are established in the following table with the following exceptions:

1. All waterfowl hunting starts at noon on the first day of the duck hunting season established in s. NR 10.01(1)(b).

2. The hunting hours in the Theresa goose management zone close at 1:00 p.m. daily except on the first day of the duck hunting season established in s. NR 10.01 (1) (b) when the hunting hours close as shown in the table.

	Sept	ember	Oct	tober	Nov	ember	December		
DAY	A.M.	P.M.	A.M.	P.M.	A.M.	P.M.	A.M.	P.M	
1	. 5:12	6:27	5:48	5:31	6:27	4:40	7:05	4:12	
2	. 5:13	6:26	5:49	5:30	6:29	4:38	7:07	4:11	
3	. 5:15	6:24	5:50	5:28	6:30	4:37	7:09	4:11	
4	. 5:16	6:22	5:51	5:26	6:31	4:36	7:10	4:11	
5	. 5:17	6:20	5:52	5:24	6:33	4:34	7:11	4:11	
6	. 5:18	6:18	5:54	5:22	6:34	4:33	7:12	4:10	
7	. 5:19	6:16	5:55	5:21	6:35	4:32	7:13	4:10	
8	. 5:20	6:15	5:56	5:19	6:37	4:31	7:14	4:10	
9	. 5:22	6:13	5:57	5:17	6:38	4:29	7:15	4:10	
0	. 5:23	6:11	5:59	5:15	6:40	4:28	7:16	4:10	
1	. 5:24	6:09	6:00	5:13	6:41	4:27	7:17	4:10	
2	. 5:25	6:07	6:01	5:12	6:42	4:26	7:17	4:10	
3	. 5:26	6:05	6:02	5:10	6:44	4:25	7:18	4:10	
	. 5:27	6:03	6:04	5:08	6:45	4:24	7:19	4:11	
5	. 5:29	6:01	6:05	5:06	6:46	4:23	7:20	4:11	
3	. 5:30	6:00	6:06	5:05	6:48	4:22	7:20	4:11	
7	. 5:31	5:58	6:08	5:03	6:49	4:21	7:21	4:11	
3	. 5:32	5:56	6:09	5:01	6:50	4:20	7:22	4:12	
)	. 5:33	5:54	6:10	5:00	6:52	4:19	7:22	4:12	
)	. 5:34	5:52	6:11	4:58	6:53	4:18	7:23	4:13	
	. 5:36	5:50	6:13	4:56	6:54	4:18	7:24	4:13	
2	. 5:37	5:48	6:14	4:55	6:55	4:17	7:24	4:13	
3	. 5:38	5:46	6:15	4:53	6:57	4:16	7:25	4:14	
	. 5:39	5:45	6:17	4:52	6:58	4:15	7:25	4:15	
5	. 5:40	5:43	6:18	4:50	6:59	4:15	7:25	4:15	
3	. 5:42	5:41	6:19	4:49	7:00	4:14	7:26	4:16	
7	. 5:43	5:39	6:21	4:47	7:02	4:14	7:26	4:17	
3	. 5:44	5:37	6:22	4:46	7:03	4:13	7:26	4:17	
)	. 5:45	5:35	6:23	4:44	7:04	4:13	7:27	4:18	
0	. 5:46	5:33	6:25	4:43	7:05	4:12	7:27	4:19	
i			6:26	4:41			7:27	4:20	

Migratory Game Bird Hunting Hours C.S.T.

(6) PHEASANT HUNTING. Pheasant hunting hours shall close at 2:00 p.m. daily within the posted boundaries of the following properties beginning the second day of the pheasant hunting season established in s. NR 10.01 (2) (c) and continuing for 13 consecutive days.

(a) Allenton (Washington county)

(b) Brooklyn (Dane and Green counties)

- (c) Collins (Manitowoc county)
- (d) Dunnville (Dunn county)
- (e) Goose Lake (Dane county)
- (f) Holland (Brown county)

(g) Horicon (Dodge county) Register, October, 1989, No. 406

DEPARTMENT OF NATURAL RESOURCES

(h) Killsnake (Calumet and Manitowoc counties)

(i) Little Scarboro — Kewaunee (Kewaunee county)

(j) Mazomanie (Dane county)

(jm) Muddy Creek (Dunn county)

(k) New Munster (Kenosha county)

(1) Theresa (Dodge and Washington counties)

(m) Tichigan (Racine county)

(n) Vernon (Waukesha county)

(o) White River (Green Lake and Marquette counties)

(p) Witwen (Sauk county)

(7) WILD TURKEY HUNTING. The hunting hours for pursuing wild turkeys shall be the same as the hours established in sub. (3) except that spring hunting hours shall close at 12:00 noon daily.

(8) EXCEPTIONS. There are no hunting hour restrictions for pursuing coyote, fox, raccoon and all wild animals for which no closed season is established except as follows:

(a) *Bow bear and deer seasons*. Hunting hours established in sub. (3) shall apply to archers pursuing any species during the bow bear season established in s. NR 10.01 (3) (g) and during the bow deer season established in s. NR 10.01 (3) (em).

(b) *Gun deer season*. Hunting hours established in sub. (3) shall apply to bow and gun hunters pursuing any species during the gun deer season established in s. NR 10.01 (3) (e).

History: 1-2-56; am. (2); cr. (2m), Register, August, 1956, No. 8, eff. 9-1-56; am. (2m), Register, August, 1957, No. 20, eff. 9-1-57; am. (2), (2m) and (3), Register, August, 1958, No. 32, eff. 9-1-58; r. and recr. Register, August, 1959, No. 44, eff. 9-1-59, am. (2), cr. (2m) Register, Sept. 1959, No. 45, eff. 10-1-59; am. (2) and r. (2m), Register, September 1960, No. 57, eff. 10-1-60; am. (2), cr. (2m), Register, September, 1961, No. 69, eff. 10-1-61; r. and recr. (2) and (2m), Register, August, 1962, No. 80, eff. 9-1-62; r. and recr. Register, August, 1966, No. 123, eff. 4-1-66; r. and recr. Register, August, 1966, No. 128, eff. 9-1-66; r. cr. (2); cr. (4) Register, September, 1966, No. 129, eff. 10-1-66; r. and recr. (2) and (3), Register, August, 1967, No. 140, eff. 9-1-67; renum. to be NR 10.06; r. (4), Register, September, 1972, No. 201, eff. 10-1-72; am. (3), Register, August, 1973, No. 188, eff. 9-1-71; am. (3). Register, September, 1973, No. 213, eff. 10-1-73; am. (2), Register, September, 1973, No. 213, eff. 10-1-73; am. (2), Register, September, 1975, No. 233, eff. 11-1-75; am. (2) (d) (eff. 6-1-76), am. (2) (d), eff. 9-24-75; am. (2) (d), Register, October, 1975, No. 231, eff. 4-1-76; nm. (2) (c), Register, May, 1975, No. 245, eff. 8-15-76; am. (2) (d) and (3), Register, November, 1976, No. 251, eff. 12-1-76; am. (2) (a), Register, May, 1977, No. 257, eff. 6-1-77; r. and recr. (2) (d), Register, February, 1978, No. 266, eff. 3-1-78; am. (2) (c), and (e), Register, May, 1977, No. 257, eff. 6-1-77; r. and recr. (2) (d), Register, March, 1984, No. 339, eff. 4-1-84; am. (2) (c), Register, November, 1982, No. 323, eff. 12-1-82; am. (2) (d), Register, November, 1985, No. 352, eff. 5-1-85; cr. (6) (jm), Register, October, 1986, No. 370, eff. 11-1-80; r. and recr. (2) (d), Register, December, 1987, No. 284, eff. 1-1-84; r. and recr. (2) (b), (3) to (5), r. (2) (d), renum. (2) (e) to be (3) (b), cr. (7) and (8), Register, October, 1988, No. 394, eff. 1-1-88; r. and recr. (4), Register, January 1989 No. 39

NR 10.07 General hunting. (1) PROHIBITED METHODS. No person shall:

(a) *Aircraft*. Hunt with the aid of an airplane, including the use of an airplane to spot, rally or drive wild animals for hunters on the ground.

Register, October, 1989, No. 406

119

120 WISCONSIN ADMINISTRATIVE CODE

(b) *Devices.* 1. Place, operate or attend, spread, or set any net, pitfall, snare, spring gun, pivot gun, swivel gun, or other similar contrivance for the purpose of catching or which might catch, take or ensnare wild animals.

2. Use or possess any snare, trap or device designed or used for the purpose of driving rabbits out of their holes or dens.

(d) Molesting. Molest the nest or den of any squirrel.

(e) Ferret. Use or possess any ferret while hunting.

(f) *Retrieval*. Fail to make every reasonable effort to retrieve all wild animals killed or crippled; and until such effort is made, such wild animals shall be included in the daily bag.

(g) *Baiting.* 1. Place, use or hunt over bait contained within metal, paper, plastic, glass, wood or other nondegradable materials.

2. Except as established in s. NR 10.12 (1) (h), use any bait material for attracting wild animals other than fruit, vegetables, grains, pastry or liquid scent. All such solid material shall be confined to a hole in the ground measuring no more than 2 feet square.

3. Place or hunt over bait or liquid scent within 50 yards of any trail, road or campsite used by the public.

4. Exception: This subsection does not prohibit hunting over bait materials deposited by natural vegetation or found solely as a result of normal agricultural practices.

(h) Salt. Hunt by the use or aid of salt.

(i) *Dog use.* Hunt or pursue any free-roaming wild animal with the aid of dog or dogs May 1 to June 30 in that portion of the state north of the highways shown on the following map except for dog trials and training under permit as established by ch. NR 17:

Register, October, 1989, No. 406

(b) It is likely that a failure to reduce the deer population to the overwinter population goals in the unit will result in increased deer damage to commercial seedings or crops on agricultural lands, nurseries or orchards or a waste of the resource.

(3) NOTICE. Modification by the secretary under sub. (1) shall become effective upon issuance of an order and publication in the official state newspaper. In addition, a copy of the order shall be provided to newspapers in the area affected and to all legislators.

History: Cr. Register, September, 1985, No. 357, eff. 10-1-85; am. (1) and (2) (a), Register, July, 1988, No. 391, eff. 8-1-88,

NR 10.12 Migratory game bird hunting. (1) PROHIBITED METHODS. No person shall hunt any migratory game bird by any of the following methods:

(a) Sinkbox. From or by means, aid or use of a sinkbox or any other type of low floating device, having a depression affording the hunter a means of concealment beneath the surface of the water.

(b) Boats. From any boat or craft other than those propelled by paddle, oar or pole. When motors or sails are attached to the boat, the motor shall be completely shut off and the sail furled, and the boat's progress stopped before a firearm may be loaded.

(c) Structures. From any pier, dam, dock or similar structure.

(d) Rallying. By the use or aid of any water, air or motor-driven land conveyance used for the purpose of or resulting in stirring up, driving or rallying.

(e) Bird calls. By the use or aid of recorded or electrically amplified bird calls or sounds or imitations thereof.

(f) Live decoys. By using directly or indirectly any live tame or captive ducks or geese for decoy purposes regardless of the distance intervening between any such live decoys and the position of the hunter. All live tame or captive ducks and geese shall be removed for a period of 10 consecutive days prior to hunting, and confined within an enclosure which substantially reduces the audibility of their calls and totally conceals these live birds from the sight of migratory waterfowl.

(g) Decoy use. By the use or aid of decoys which are: placed beyond 200 feet from the blind or cover in which the hunter is located. In addition, it is unlawful to:

a. Place in the water prior to one hour before opening hunting time.

b. Leave in the water unattended.

c. Leave in the water more than 20 minutes after the close of hunting time.

(h) Baiting. 1. By the use or aid of salt or shelled or shucked or unshucked corn, wheat or other grains or other feed or means of feeding similarly used to lure, attract or entice such birds to, on, or over the area her Mach where hunters are attempting to take them. A baited area is considered $\frac{q}{10}$ to be baited for 10 days after the removal of the bait.

energen 156-9/15/89

Register, January, 1989, No. 397

WISCONSIN ADMINISTRATIVE CODE

132 NR 10

2. This subsection shall not be construed to apply to propagating, scientific or other operations in accordance with the terms of lawfully issued state and federal permits, or to the taking of birds over salt blocks, properly shocked corn, standing crops (including aquatics), grains found scattered solely as a result of normal agricultural practices, flooded standing crops or flooded harvested crop lands, or to the feeding of migratory game birds at any time not in connection with hunting.

(2) POSSESSION. No person shall possess any live or crippled migratory game bird reduced to possession by means of hunting. Such bird shall be immediately killed and become a part of the daily bag limit.

(3) OPEN WATER RESTRICTIONS. No person may hunt waterfowl in open water from any blind which may include any boat, canoe, raft, contrivance or similar device except:

(a) *Mississippi river*. Blinds in any of the waters of the Mississippi river and adjoining counties provided the blinds are securely anchored and located not more than 100 feet from any shoreline including islands. Blinds in open water in Grant county and the Lake Pepin portions of the Mississippi river are permitted regardless of the distance from shore provided the blinds are securely anchored.

(b) Great Lakes area. Blinds in open waters of Lake Superior, Lake Michigan and Green Bay beyond 500 feet of any lake or bay shoreline. Blinds do not have to be anchored in these areas.

(c) Lake Winnebago and Petenwell flowage. Blinds in open waters of Lake Winnebago and Petenwell flowage (north of state highway 21 and south of state highway 73) if more than 1,000 feet from any shoreline including islands provided blinds are securely anchored.

(d) *Blind removal*. All open water blinds shall be removed at the close of hunting hours each day.

(4) SPECIAL BLIND RESTRICTIONS. The department may restrict hunters to certain blind locations within the Collins, Pine Island and Theresa state wildlife areas by posted notice. If posted, maps shall be provided by the department indicating where blind sites are located. The following blind restictions apply to goose hunting in the Collins, Horicon and Theresa zones:

(a) Zone restrictions. On any land within the Horicon intensive management zone established in s. NR 10.31 (5) and on private land, unless leased by the department for public hunting, within the Collins and Theresa zones established in s. NR 10.31 (3) and (10), no person may hunt geese except from a blind.

(b) *Hunter limits.* No more than 2 hunters may occupy any blind at one time nor may any person hunt waterfowl from a blind placed within 200 yards of any other blind occupied by one or more waterfowl hunters or within 100 yards of the property boundary on which the blind is located.

(c) *Game retrieval*. Downed game birds may be retrieved outside blinds with the aid of guns and dogs or by hand.

(5) TAKING METHODS. No person shall hunt any migratory bird: Register, January, 1989, No. 397

9/15/89

(a) Guns and devices. With a trap, snare, net, rifle, pistol, crossbow other than in s. 29.104, Stats., swivel gun, punt gun, battery gun, machine gun, fishhook, poison, drug, explosive, stupefying substance or shotgun of a larger bore than a no. 10 gauge.

(b) Shotgun capabilities. With any automatic-loading or hand-operated repeating shotgun capable of holding more than 3 shells the magazine of which has not been cut off or plugged with a one-piece filler incapable of removal without disassembling the gun so as to reduce the capacity of said gun to not more than 3 shells at one time in the magazine and chamber combined.

(c) Legal means. By any means other than a shotgun fired from the shoulder or a bow and arrow, or by falconry.

(d) Non-toxic shot requirements. While hunting waterfowl and coot within any area of the state, no person may:

1. Take, catch, kill or pursue waterfowl and coot with any shotshell loaded with any material other than nontoxic shot.

2. Possess any shotshell loaded with any material other than nontoxic shot.

Note: Muzzle-loading firearms are not restricted by this rule because shotshells are not part of their mechanism.

(6) TAGGING. No person may give, put or leave migratory game birds at any place, other than at that person's permanent abode, or in the custody of another person unless the birds are tagged individually or collectively with tags bearing the following information:

(a) The hunter's signature,

(b) The hunter's address,

(c) The total number of birds tagged, by species, and

(d) The dates the birds were killed.

Note: Tagging is required if the birds are being transported by another person for the hunter, or if the birds have been left for cleaning, storage (including temporary storage), shipment, or taxidermy services.

(7) DRESSING. No person may completely dress any migratory game bird and then transport the bird from the field. The head or one fully feathered wing shall remain attached to all migratory game birds being transported from the field to the person's permanent abode or a preservation facility.

(8) SHIPMENT. No person may ship migratory game birds unless the package is marked on the outside with:

(a) The name and address of the person sending the birds,

(b) The name and address of the person to whom the birds are being sent, and

(c) The number of birds, by species, contained in the package.

(9) IMPORTATION. (a) One fully-feathered wing shall remain attached to all migratory game birds being transported between the port of entry and the possessor's permanent abode or to a preservation facility.

Register, January, 1989, No. 397

133

(b) No person may import migratory game birds belonging to another person.

Note: Violation of state migratory game bird regulations is also a violation of federal regulations. Importation restrictions do not prohibit the importation of legally taken, fully feathered migratory game birds for mounting purposes by a taxidermist holding a valid federal permit and licensed by the U.S. department of agriculture to decontaminate birds.

eral permit and licensed by the U.S. department of agriculture to decontaminate birds. History: 1-2-56; am. (2) (c), (3) (a), (4), (5) (c), Register, August, 1956, No. 8, eff. 9-1-56; am. (1) (e) and (2) (c) and r. (5) (b), Register, August, 1958, No. 32, eff. 9-1-58; am. (1) (b); r. and recr. (1) (d); cr. (1) (f) and (g); am. (5) (a), Register, September, 1960, No. 57, eff. 10-1-60; r. and recr. (1) (f), Register, August, 1961, No. 68, eff. 9-1-61; r. and recr. (1) (f), Register, September, 1963, No. 93, eff. 10-1-63; r. (5) (c) Register, August, 1965, No. 116, eff. 9-1-65; am. (5) (a), Register, September, 1965, No. 117, eff. 10-1-65; am. (1) (f), Register, September, 1966, No. 129, eff. 10-1-66; am. (2) (b); cr. (2) (d), (e) and (e), Register, August, 1967, No. 140, eff. 9-1-67; emer. am. (1) (f), eff. 9-30-68; emerg. am. (2) (c), eff. 10-11-68, emerg. am. (1) (f) and (2) (c), eff. 8-30-69; am. (1) (f) and (2) (c), Register, November, 1969, No. 152, eff. 9-1-68; emerg. am. (1) (f), eff. 9-30-68; emerg. am. (2) (b), Register, September, 1971, No. 189, eff. 10-1-71; emerg. am. (1) (f) eff. 10-1-70; am. (2) (b), Register, September, 1971, No. 189, eff. 10-1-71; emerg. am. (1) (f) eff. 10-10-72; emerg. am. (2) (a), eff. 9-24-75; am. (2) (a), Register, June, 1976, No. 246, eff. 7-1-76; am. (2) (b), Register, January, 1977, No. 253, eff. 2-1-77; am. (5), Register, December, 1977, No. 264, eff. 1-1-78; r. (2)(a), r. and recr. (2)(c), and cr. (5)(b), Register, February, 1978, No. 266, eff. 3-1-78; r. and recr. (1) to (4) and (5) (a), cr. (5) (intro.), renum. (5) (b) to be (5) (d), Register, May, 1978, No. 269, eff. 6-1-78; r. and recr. (3)(d) and (5)(d) 2., Register, December, 1978, No. 276, eff. 1-1-79; r. and recr. (1) (g), Register, August, 1979, No. 284, eff. 9-1-79; r. and recr. (3) (b), Register, April, 1980, No. 252, eff. 5-1-80; am. (3) (d) 1. and 2., Register, March, 1982, No. 315, eff. 4-1-82; am. (3) (d) (intro.), Register, April, 1982, No. 316, eff. 5-1-82; am. (5) (d) 2.b., Regis

NR 10.125 Canada goose hunting. (1) PERMIT REQUIREMENTS. (a) Permit possession. No person may hunt Canada geese in any area of the state without having on their person a current, valid Canada goose hunting permit.

(b) *Permit validity*. Permits and any associated carcass tags are valid only in the zones and for the time periods specified on the permit during the open season established for Canada geese.

(c) *Permit quota*. The number of Canada goose permits issued by the department annually under this section and under s. NR 19.84 shall be based upon the assigned federal quota and distributed within established zones based upon the general distribution of geese within the state and the previous year's hunter success rates.

(d) Permit application procedures. 1. Application forms supplied by the department shall be completed and submitted by the applicant together with the appropriate hunting license stub, senior citizen recreation card number, hunter education certificate number or bow license number. Applications shall be postmarked no later than the second Friday in September or hand delivered to the department license section no later than 4:30 p.m. on that Friday each year.

Note: The license section address is 101 South Webster, Box 7924, Madison, WI 53707.

2. No person may submit more than one application per year or an application containing false information. Register, January, 1989, No. 397

renum to (C) 1. CH . 9/15/89 De . 2.+3. 266. 9/15/89

3. If 2 or more persons wish to hunt together in the Collins, Horicon or Pine Island zones, each must fill out an application form and submit them together in one envelope clearly marked "group application" on the outside. A group application shall be considered one application.

4. Applicants may indicate preference for any zone and period.

5. Persons not applying by the permit application deadline for Collins, Horicon or Pine Island zones may apply for a Theresa or Exterior zone Horizon or Pine Island zones may apply for a Theresa or Exterior zone permit provided the Canada goose season is open in the zone of $\frac{1}{2h_{\rm CM}/2}$ application.

a. Theresa zone permit applicants shall obtain their permits in person a. There is a zone permit applicants shall obtain the permit department stations from 5:30 a.m. to 3:00 p.m. during the $\frac{1}{9/15}$ open season for Canada goose hunting.

b. Exterior zone applicants may complete and submit the department supplied application form by mail or in person to the address identified on the form or hand delivered to the department license section no later than 4:30 p.m. Monday through Friday during the open season.

Note: The license section address is 101 South Webster, Box 7924, Madison, WI 53707.

(d) Permit issuance procedures. The department shall issue Canada goose hunting permits in the following manner:

1. Permit quantities shall be limited for the Collins, Horicon and Pine Island zones only. All other eligible zone applicants shall receive a permit provided the zone's harvest quota has not been reached.

2. When Collins, Horicon or Pine Island zone applications exceed the number of permits available, successful applicants shall be randomly selected and priority given to persons who applied for a permit, but were unsuccessful the previous year.

3. If the number of Collins, Horicon or Pine Island zone permit applications are less than the number of permits available for any time period, the department may issue the remaining permits to successful applicants by random selection and increase the applicant's season bag limit accordingly.

4. Horicon zone permit holders possessing a current, valid permit with an unused carcass tag may also hunt in the Theresa zone provided:

a. The Thresa zone harvest quota has been reached; and

b. The federally assigned season framework has not been terminated; and

c. Approval is obtained based on subpars. a. and b. from the person in charge of the department goose registration station located adjacent to the village of Theresa Station.

5. Exterior zone permits may be issued to applicants appearing in person at select department offices Monday through Friday, 8:00 a.m. - 4:30 p.m.

(e) Permit validation procedures. Except in the Theresa zone, when a there are a there are a solution of the second secon Canada goose is taken and before it is transported in any manner, the hunter shall validate the permit by slitting or punching the mark indicating the month and day the goose was killed and following the carcass

and 19/15/87

Register, July, 1989, No. 403

tag marking procedures established in sub. (2) (b). Failure to follow the validation procedure invalidates the permit and renders any goose in possession illegal.

(2) CARCASS TAG REQUIREMENTS. The following carcass tag requirements apply to Canada goose hunting in the Collins, Horicon, Pine Island and Theresa zones:

(a) *Tag possession*. No person may hunt Canada geese without being in possession of a valid carcass tag issued by the department.

(b) Tagging requirements. When a Canada goose is taken and before it is carried by hand or transported in any manner, the hunter shall:

1. Validate the permit by tearing or cutting out notches on the tag designating the month, day and time of kill. Failure to follow the validation procedure in this manner invalidates the permit and renders any goose in possession illegal.

2. Completely attach and seal the paper tag, utilizing its own adhesive, to the neck of the goose.

3. No person may possess or transport a Canada goose unless it is tagged with a validated tag.

(c) Transportation restrictions. The hunter shall:

1. Transport the goose in a motor vehicle in such a manner that the tag attached to the goose cannot be handled or manipulated by any occupant of the vehicle.

2. Keep the tag attached to the goose until it reaches the personal abode of the person taking it.

(3) REGISTRATION REQUIREMENTS. Canada geese killed in the Theresa zone shall be registered at on-site department stations no later than 8:00 p.m. on the opening day of the zone's duck season and no later than 3:00 p.m. on the day it was killed during the remainder of the season.

(4) ADDITIONAL TAGS. Theresa zone hunters may obtain one additional carcass tag for each consecutive time period provided:

1. The zone harvest quota has not been reached; and

^{2.} The additional carcass tag is used in a valid time period established in s. NR 10.01 (1) (g).

(5) REPORTS. (a) Report card issuance. Canada goose harvest reports shall be issued to each successful applicant for the Collins, Horicon, Pine Island and Exterior zones.

1. Collins, Horicon and Pine Island zone permit holders shall be issued one report card for each Canada goose permitted by bag limit during the open season.

2. Exterior zone permit holders shall be issued 5 report cards. Additional report cards may be issued at select department offices to applicants appearing in person.

(b) Harvest reports. Except for Theresa zone permittees, each successful Canada goose hunting permit holder shall complete and submit a har-Register, July, 1989, No. 403



136

tag marking procedures established in sub. (2) (b). Failure to follow the validation procedure invalidates the permit and renders any goose in possession illegal.

(2) CARCASS TAG REQUIREMENTS. The following carcass tag requirements apply to Canada goose hunting in the Collins, Horicon, Pine Island and Theresa zones:

(a) Tag possession. No person may hunt Canada geese without being in possession of a valid carcass tag issued by the department.

(b) Tagging requirements. When a Canada goose is taken and before it is carried by hand or transported in any manner, the hunter shall:

1. Validate the permit by tearing or cutting out notches on the tag designating the month, day and time of kill. Failure to follow the validation procedure in this manner invalidates the permit and renders any goose in possession illegal.

2. Completely attach and seal the paper tag, utilizing its own adhesive, to the neck of the goose.

3. No person may possess or transport a Canada goose unless it is tagged with a validated tag.

(c) Transportation restrictions. The hunter shall:

1. Transport the goose in a motor vehicle in such a manner that the tag attached to the goose cannot be handled or manipulated by any occupant of the vehicle.

2. Keep the tag attached to the goose until it reaches the personal abode of the person taking it.

(3) REGISTRATION REQUIREMENTS. Canada geese killed in the Theresa zone shall be registered at on-site department stations no later than 8:00 p.m. on the opening day of the zone's duck season and no later than 3:00 p.m. on the day it was killed during the remainder of the season.

(4) ADDITIONAL TAGS. Theresa zone hunters may obtain one additional carcass tag for each consecutive time period provided:

1. The zone harvest quota has not been reached; and

2. The additional carcass tag is used in a valid time period established in s. NR 10.01 (1) (g).

(5) REPORTS. (a) Report card issuance. Canada goose harvest reports shall be issued to each successful applicant for the Collins, Horicon, Pine Island and Exterior zones.

1. Collins, Horicon and Pine Island zone permit holders shall be issued one report card for each Canada goose permitted by bag limit during the open season.

> 2. Exterior zone permit holders shall be issued 5 report cards. Additional report cards may be issued at select department offices to applicants appearing in person.

(b) Harvest reports. Except for Theresa zone permittees, each successful Canada goose hunting permit holder shall complete and submit a har-Register, July, 1989, No. 403

136

and d

246.9/15/89

vest report on forms supplied by the department. The report shall be submitted to the department within 48 hours of harvesting a goose.

(c) *Hunting reports.* The department may require any permit holder to provide the department a goose hunting report. The selected hunter shall be required to complete the report and mail it within 48 hours of receipt.

Note: The hunting report forms will be mailed to certain hunters only.

(6) Canada goose limits. The daily bag limit on Canada geese statewide is not more than that permitted in any one zone within the state and no person may possess or transport more than the daily bag limit or aggregate daily limit, whichever applies, or migratory game birds, tagged or not tagged, at or between the place where taken and either the person's personal abode or temporary or transient place of lodging; or a commercial preservation facility.

History: Cr. (1) to (5), (6) renum. from NR 10.01 (1) (h), Register, July, 1988, No. 391, eff. 8-1-88; emerg. am. (1) (c), eff. 9-21-88; am. (1) (c), Register, January, 1989, No. 397 eff. 2-1-89; am. (5) (a) 2., Register, July, 1989, No. 403, eff. 8-1-89.

NR 10.13 Furbearing animals. (1) PROHIBITED METHODS. No person may:

(a) *Hunting*. Hunt any beaver, fisher, mink, muskrat, or otter with the aid of any spear, gun or dog except that:

1. The owner or occupant of any land and members of their families may shoot or trap beaver on their respective lands without license as 10/16789 established in s. 29.24, Stats.

2. Agents possessing written authorization from the landowner, land lessee or responsible governmental body may use firearms to shoot beaver in damage control areas established in s. NR 19.85.

(b) *Trapping.* 1. Traps. Set out or place traps, whether set or sprung, during the closed season.

2. Bait or scent. Set out or place any bait or scent for attracting furbearing animals during the closed season. During the open season, no person may use sight exposed bait consisting of feathers, animal flesh, fur, hide or entrails within 25 feet of any trap.

3. Trap limit. Set, place or operate more than 75 traps of any kind for the purposes of capturing furbearing animals.

4. Water sets. Take, capture or kill, or attempt to take, capture, or kill any furbearing animals at any time by means of water sets except during that period when and in those areas where there is an open season for trapping muskrat, beaver, or otter. In addition, persons removing beaver under s. NR 19.85 may use watersets.

5. Trap placement. Set any trap or traps at any time within 15 feet of any beaver house or beaver dam, except when participating under a beaver damage control subsidy agreement as established in s. NR 19.85 or when trapping under the landowner authority established by 29.24, Stats.

Note: The rule exception allows trapping on beaver houses and dams.

6. Trap use. It shall be unlawful for any person to set, place, operate or possess while on or adjacent to waters of this state, any trap other than a Register, July, 1989. No. 403

emeny cm 19/16/29

steel-jawed trap or live traps for the purpose of taking, capturing, or killing fur-bearing animals. Such live traps shall be constructed so that not more than one animal can be taken or captured in any single trap setting.

7. Artificial structures. No person shall construct or place on the ice of any of the waters of this state any artificial house or den for the purpose of taking, catching, or killing any fur-bearing animals, or place or set therein any trap or traps of any kind which might take, catch, or kill furbearing animals.

8. Killer traps. No person may set, place, or operate any killer type trap of the conibear type that is larger than $7'' \times 7''$ unless it is located completely underwater at all times.

9. Steeljawed traps. It shall be unlawful for any person to set, place or operate any steel jaw trap with a spread width of more than 8 inches.

10. Toothed traps. No person may set, place or operate any steel jawed trap with teeth unless it is located completely underwater at all times.

11. Minimum waterset. Except when the muskrat and mink season is open, no person may set, place or operate any waterset smaller than $5\frac{1}{2}$ " jaw spread for steel jaw traps and $6\frac{3}{4}$ " x $6\frac{3}{4}$ " for killer traps of the conibear type.

12. Killer trap placements. No person may set, place or operate any killer trap of the conibear type greater than $6'' \ge 6''$ or 6'' in diameter in the following locations:

a. Within 3 feet of any federal, state or county road rights-of-way culvert unless completely submerged in water.

b. Within 3 feet of any woven or welded wire mesh type fence.

c. Within 100 yards of any building devoted to human occupancy without the owner's consent.

(2) MOLESTING. While hunting or trapping, no person shall:

(a) Raccoon. Molest any raccoon den or den trees.

(b) Mink. Molest any mink den.

(c) *Muskrat and beaver*. Molest any muskrat house, muskrat feeding house, beaver house or beaver dam. However, beaver dams may be altered by persons participating under a beaver damage control subsidy agreement as established in s. NR 19.85 or when participating under the landowner authority established by s. 29.24, Stats.

(3) TRAPPING HOURS. (a) Legal time period. The trapping hours shall be from 6:00 a.m. to 7:00 p.m. (CST).

(b) Illegal time period. It shall be unlawful for any person to set or reset any trap or traps or attend any trapline from 7:00 p.m. to 6:00 a.m. (CST).

(c) Special checking period. All dry land sets shall be checked and animals therein removed at least once each day.

History: 1-2-56; am. (1), Register, August, 1962, No. 80, eff. 9-1-62; r. and recr. (1) and (3), Register, August, 1964, No. 104, eff. 9-1-64; r. and recr. (3), Register, August, 1966, No. 128, eff. 9-1-66; renum. to be NR 10.13; am. (3), Register, June, 1970, No. 174, eff. 7-1-70; am. (1),

Register, July, 1989, No. 403

10/16/89 emerg or 13.

emerg.

emus

am

138

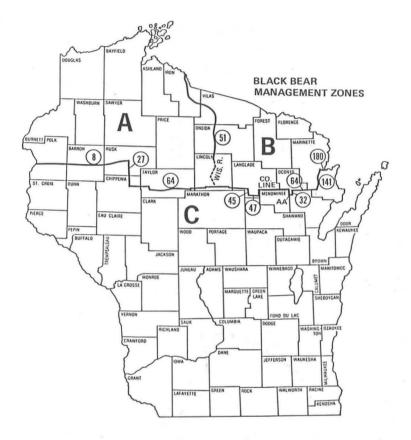
emerg.

emerg am. 10/11/89

DEPARTMENT OF NATURAL RESOURCES

NR 10.30 Black bear hunting zones. Black bear hunting zones are established as designated on the following map:

History: Cr. Register, July, 1987, No. 379, eff. 8-1-87.



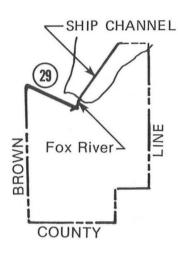
Register, January, 1989, No. 397

153

WISCONSIN ADMINISTRATIVE CODE

NR 10.31 Canada goose management zones. Canada goose management zones are established by the following maps:

(1) BROWN COUNTY ZONE.



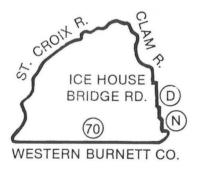
(2) BURNETT COUNTY ZONE.



energ

9/15/89

to (1)(a) Cr. (1) (intero.)



Register, January, 1989, No. 397

154

DEPARTMENT OF NATURAL RESOURCES

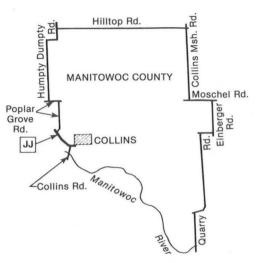
155 NR 10

to

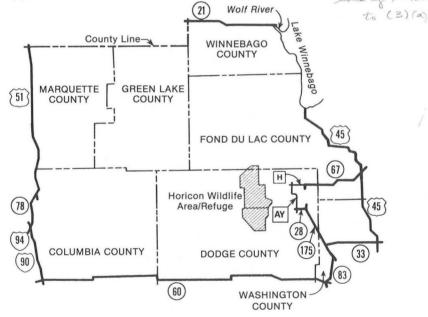
(2

in



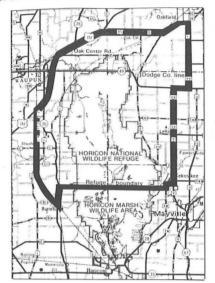






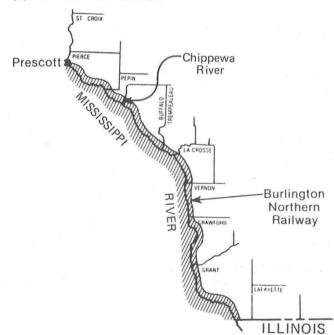
Register, January, 1989, No. 397

(5) HORICON INTENSIVE MANAGEMENT ZONE.



(6) MISSISSIPPI RIVER ZONE.



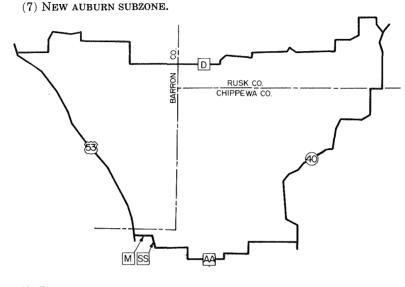


Register, January, 1989, No. 397

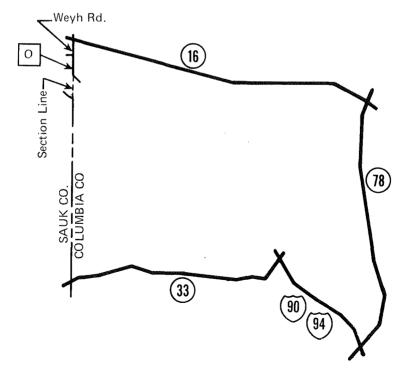
156

Nenum to (3) (6)



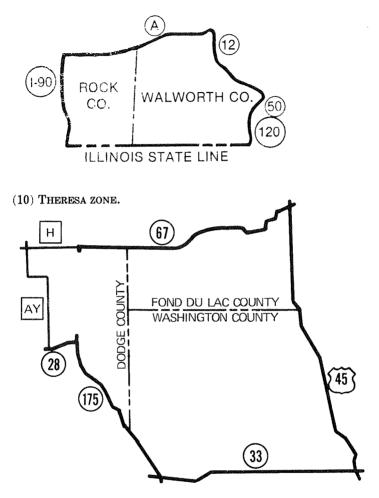


(8) PINE ISLAND ZONE.



Register, January, 1990, No. 409

(9) ROCK PRAIRIE ZONE.



History: Cr. Register, July, 1988, No. 391, eff. 8-1-88; r. and recr. (7), Register, October, 1989, No. 406, eff. 11-1-89.

158