#### Chapter NR 11

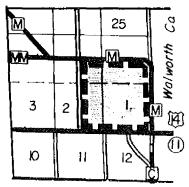
### CLOSED AREAS

hunting (p. 162) (p. 188)  NR 11,03 Duck closed area (p. 167) NR 11,09 Beaver/otter closed are NR 11,031 Duck closed area; trapping per-					
bance prohibited (p. 162) NR 11.02 Waterfowl closed areas except gun deer and special goose hunting (p. 162) NR 11.03 Duck closed area (p. 167) NR 11.04 Duck closed area; trapping permitted (p. 168) NR 11.04 Duck closed area; gun deer hunting permitted (p. 181) NR 11.04 Duck closed area; trapping and gun deer hunting permitted (p. 184) NR 11.04 Duck closed area; trapping and deer hunting permitted (p. 184) NR 11.05 Migratory bird closed area;  NR 11.07 Waterfowl retrieving 20 187) NR 11.08 Sharp-tailed grouse close (p. 188) NR 11.09 Beaver/otter closed area 189) NR 11.10 Deer closed area; trapping mitted (p. 194) NR 11.11 Deer closed area; trapping mitted (p. 194) NR 11.12 State trail closed area (p. 187) NR 11.05 Migratory bird closed area;				NR 11.06	
NR 11.02 Waterlowl closed areas except gun deer and special goose hunting (p. 162) NR 11.03 Duck closed area (p. 167) NR 11.04 Duck closed area; trapping permitted (p. 168) NR 11.04 Duck closed area; gun deer hunting permitted (p. 181) NR 11.04 Duck closed area; trapping and gun deer hunting permitted (p. 181) NR 11.04 Duck closed area; trapping and gun deer hunting permitted (p. 184) NR 11.04 Duck closed area; trapping and deer hunting permitted (p. 184) NR 11.05 Migratory bird closed area; trapping and deer hunting permitted (p. 185) NR 11.05 Migratory bird closed area; trapping and deer hunting permitted (p. 185) NR 11.05 Migratory bird closed area; trapping and deer hunting permitted (p. 185) NR 11.05 Migratory bird closed area; trapping and deer hunting permitted (p. 185) NR 11.05 Migratory bird closed area; trapping and deer hunting permitted (p. 185) NR 11.08 Sharp-tailed grouse close (p. 188) NR 11.09 Beaver/otter closed area; 189) NR 11.10 Deer closed area; trapping and mitted (p. 194) NR 11.11 Deer closed area; trapping and deer hunting permitted (p. 181) NR 11.12 Permitted (p. 181) NR 11.13 Phens closed area; trapping and deer hunting permitted (p. 181) NR 11.14 Deer closed area; trapping and deer hunting permitted (p. 181) NR 11.15 Migratory bird closed area; trapping and deer hunting permitted (p. 181)	NR	11,011			
gun deer and special goose hunting (p. 162) NR 11.03 Duck closed area (p. 167) NR 11.031 Duck closed area; trapping permitted (p. 168) NR 11.04 Duck closed areas; gun deer hunting permitted (p. 181) NR 11.041 Duck closed area; trapping and gun deer hunting permitted (p. 181) NR 11.042 Duck closed area; trapping and deer hunting permitted (p. 184) NR 11.042 Duck closed area; trapping and deer hunting permitted (p. 185) NR 11.05 Migratory bird closed area;				NR 11.07	
hunting (p. 162) NR 11.03 Duck closed area (p. 167) NR 11.03 Duck closed area; trapping permitted (p. 168) NR 11.04 Duck closed areas; gun deer hunting permitted (p. 181) NR 11.04 Duck closed area; trapping and gun deer hunting permitted (p. 184) NR 11.04 Duck closed area; trapping and deer hunting permitted (p. 185) NR 11.05 Migratory bird closed area;  (p. 188) NR 11.09 Beaver/otter closed are 189) NR 11.10 Fisher/marten closed area; 191) NR 11.11 Deer closed area; trappin mitted (p. 194) NR 11.12 State trail closed area; NR 11.13 Public lands closed area (p. 185) NR 11.05 Migratory bird closed area;	NR	11.02	Waterlowl closed areas except		187)
hunting (p. 162) NR 11.03 Duck closed area (p. 167) NR 11.041 Duck closed area; trapping and gun deer hunting permitted (p. 184) NR 11.042 Duck closed area; trapping and deer hunting permitted (p. 184) NR 11.042 Duck closed area; trapping and deer hunting permitted (p. 185) NR 11.045 Migratory bird closed area;    NR 11.05   Seaver/otter closed area (p. 189)   NR 11.09   Beaver/otter closed area (p. 189)   NR 11.10   Fisher/marten closed area (p. 191)   NR 11.11   Deer closed area; trapping and deer hunting permitted (p. 184)   NR 11.12   NR 11.13   Public lands closed area (p. 11.14   Pheasant closed area (p. 11.15   P			gun deer and special goose	NR 11.08	Sharp-tailed grouse closed area
NR 11.031 Duck closed area; trapping permitted (p. 168) NR 11.04 Duck closed areas; gun deer hunting permitted (p. 181) NR 11.041 Duck closed area; trapping and gun deer hunting permitted (p. 184) NR 11.042 Duck closed area; trapping and deer hunting permitted (p. 185) NR 11.05 Migratory bird closed area;  189) NR 11.10 Fisher/marten closed area; 191) NR 11.11 Deer closed area; trapping and mitted (p. 194) NR 11.12 State trail closed area (p. 11.13 Public lands closed area (p. 11.14 Pheasant closed area (p. 11.15 Pheasant closed area (p. 11.16 Pheasant closed area (p. 11.17 Pheasant closed area (p. 11.18 Pheasant closed area (p. 11.19 Pheasant closed area (p. 11.19 Pheasant closed area (p. 11.19 Pheasant closed area; proposed area;					(p. 188)
mitted (p. 168) NR 11.04 Duck closed areas; gun deer hunting permitted (p. 181) NR 11.041 Duck closed area; trapping and gun deer hunting permitted (p. 184) NR 11.042 Duck closed area; trapping and deer hunting permitted (p. 185) NR 11.05 Migratory bird closed area;  NR 11.10 Fisher/marten closed area; 191) NR 11.11 Deer closed area; trapping mitted (p. 194) NR 11.12 State trail closed area (p. 181) NR 11.14 Pheasant closed area (p. 181)	NR	11.03	Duck closed area (p. 167)	NR 11.09	Beaver/otter closed area (p
mitted (p. 168) NR 11.04 Duck closed areas; gun deer hunting permitted (p. 181) NR 11.041 Duck closed area; trapping and gun deer hunting permitted (p. 184) NR 11.042 Duck closed area; trapping and deer hunting permitted (p. 185) NR 11.05 Migratory bird closed area; NR 11.10 Fisher/marten closed and 191) NR 11.11 Deer closed area; trapping mitted (p. 194) NR 11.12 State trail closed area (p. 181) NR 11.13 Public lands closed area (p. 181) NR 11.14 Pheasant closed area (p. 181)	NR	11.031	Duck closed area; trapping per-		189)
NR 11.04 Duck closed areas; gun deer hunting permitted (p. 181) NR 11.041 Duck closed area; trapping and gun deer hunting permitted (p. 182) NR 11.042 Duck closed area; trapping and deer hunting permitted (p. 185) NR 11.05 Migratory bird closed area;    NR 11.11				NR 11.10	Fisher/marten closed area (p
hunting permitted (p. 181) NR 11.041 Duck closed area; trapping and gun deer hunting permitted (p. 184) NR 11.042 Duck closed area; trapping and deer hunting permitted (p. 185) NR 11.05 Migratory bird closed area;  NR 11.11 Deer closed area; trapping mitted (p. 184) NR 11.12 State trail closed area (p. 181) NR 11.13 Public lands closed area (p. 181) NR 11.14 Pheasant closed area (p. 181)	NR	11.07		1127 -1112	
NR 11.041 Duck closed area; trapping and gun deer hunting permitted (p. 184)  NR 11.042 Duck closed area; trapping and deer hunting permitted (p. 185)  NR 11.05 Migratory bird closed area; trapping and degree hunting permitted (p. 185)	1111	11,04		ND 1111	
gun deer hunting permitted (p. 184) NR 11.042 Duck closed area; trapping and deer hunting permitted (p. 185) NR 11.05 Migratory bird closed area;  NR 11.12 State trail closed area (n. 11.13 Public lands closed area (p. 185) NR 11.14 Pheasant closed area (p. 185)	3.113	11.045		1416 11'11	
NR 11.042 Duck closed area; trapping and deer hunting permitted (p. 185) NR 11.05 Migratory bird closed area;	MI	11.041		225 44 40	
NR 11.042 Duck closed area; trapping and deer hunting permitted (p. 185) NR 11.05 Migratory bird closed area;  NR 11.14 Pheasant closed area (p. 185)			gun deer hunting permitted (p.		
deer hunting permitted (p. 185) NR 11.05 Migratory bird closed area;			184)	NR 11.13	Public lands closed area (p. 195)
deer hunting permitted (p. 185) NR 11.05 Migratory bird closed area;	NR	11.042	Duck closed area; tranning and	NR 11.14	Pheasant closed area (p. 196)
NR 11.05 Migratory bird closed area;					
	MD	11.05			
trapping permitted (p. 180)	141/	. 11.00			
			trapping permitted (p. 180)		

Note: Chapter NR 11 as it existed on October 31, 1982 was repealed and a new chapter NR 11 was created effective November 1, 1982.

NR 11.01 Waterfowl closed area. A closed season is established in the following areas as posted with department signs. No person may hunt or trap any species of wild animal thereon during the open seasons on waterfowl established in s. NR 10.01. Legally killed or crippled game may be retrieved by dog or hand.

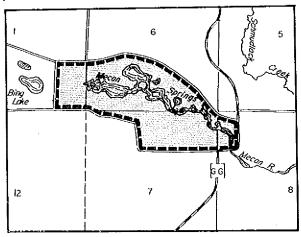
(2) ROCK COUNTY. (a) Rock county goose area. Township 2 north, range 14 east, town of Bradford and township 3 north, range 14 east, town of Johnstown.



History: Cr. Register, October, 1982, No. 322, eff. 11-1-82; am. (2) (a), Register, September, 1983, No. 333, eff. 10-1-83; r. (3), Register, September, 1984, No. 345, eff. 10-1-84; renum. (1) to be NR 11.02 (1), Register, August, 1986, No. 368, eff. 9-1-86.

NR 11.011 Waterfowl closed area: disturbance prohibited. A closed season is established in the following areas posted with department signs. No person may hunt or trap any species of wild animal or disturb water-fowl thereon from October 1 through December 31. Legally killed or crippled game may be retrieved by dog or hand.

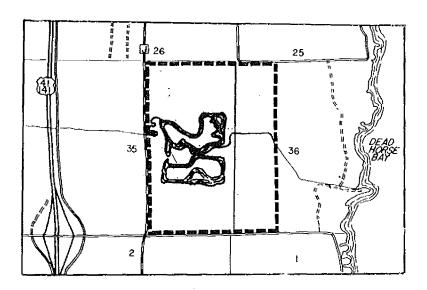
(1) Waushara county. (a)  $Mecan\ Springs$ . Township 18 north, range 9 east, towns of Richford and Coloma.



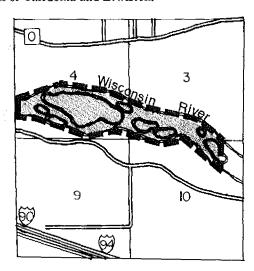
History: Cr. Register, September, 1984, No. 345, eff. 10-1-84.

NR 11.02 Waterfowl closed area except gun deer and special goose hunting. A closed season is established in the following areas as posted with department signs. No person may hunt or trap any species of wild animal thereon, except Canada geese on areas and during periods established in s. NR 10.23, and deer during periods established in s. NR 10.01 (3) (e), during the open seasons on waterfowl established in s. NR 10.01 (1). Legally killed or crippled game may be retrieved from such areas by dog or hand.

(1) Brown county. (a) Barkhausen. Township 25 north, range 20 east, town of Suamico.

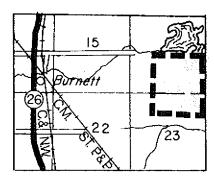


(2) Columbia county. (a)  $\it Pine\ Island.$  Township 12 north, range 8 east, towns of Caledonia and Lewiston.

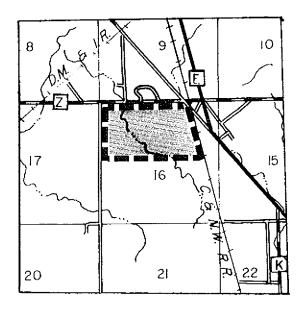


Register, January, 1989, No. 397

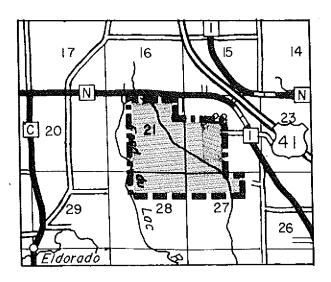
(3) Dodge county. (a)  ${\it Burnett\ Ditch}.$  Township 12 north, range 15 east, town of Burnett.



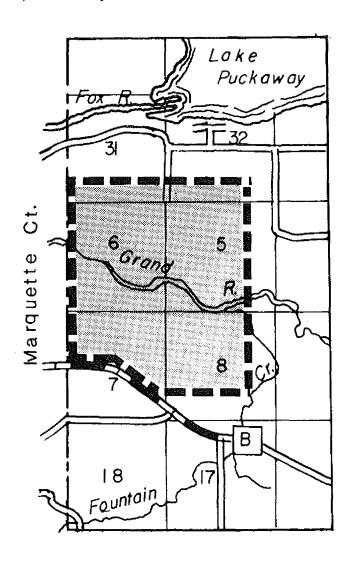
(4) Douglas county. (a) Douglas county hospital fields. Township 48 north, range 13 west, town of Packland.



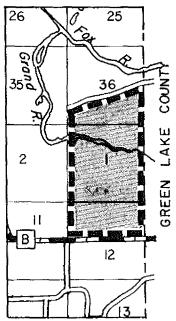
(5) Fond du lac county. (a)  ${\it Eldorado\ Marsh.}$  Township 16 north, range 16 east, town of Eidorado.



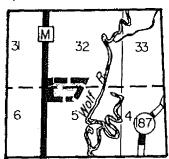
(6) Green lake county. (a)  ${\it Grand~River}$ . Township 15 north, range 11 east, town of Marquette.



(7) MARQUETTE COUNTY. (a)  $Grand\ River$ . Township 15 north, range 10 east, town of Montello.




(8) OUTAGAMIE COUNTY. (a) Outagamie wildlife area. Township 23 north, range 16 east, town of Bovina.



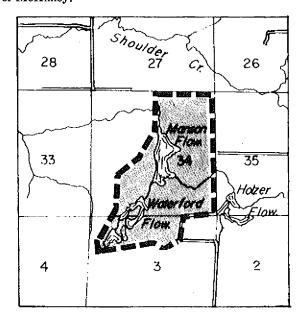
History: Cr. Register, October, 1982, No. 322, eff. 11-1-82; am. (intro.), Register, September, 1984, No. 345, eff. 10-1-84; renum. (1) to (7) to be (2) to (3) and r. and recr. (5), (1) renum. from NR 11.01 (1), Register, August, 1986, No. 368, eff. 9-1-86.

NR 11.03 Duck closed area. A closed season is established in the following areas posted with department signs. No person may hunt or trap any species of wild animal thereon during the open season on ducks established in s. NR 10.01 (1) (b). Legally killed or crippled game may be retrieved from such areas by dog or hand.

(1) St. Croix county. (a)  $\mathit{Twin\ lakes}$ . Township 29 north, range 18 west, town of Warren.



(2) TAYLOR COUNTY. (a) Pershing. Township 33 north, range 4 west, town of McKinley.

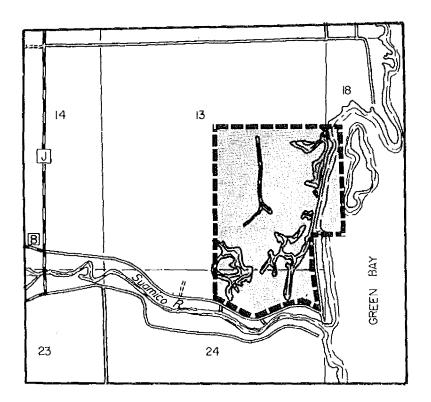


History: Cr. Register, October, 1982, No. 322, eff. 11-1-82.

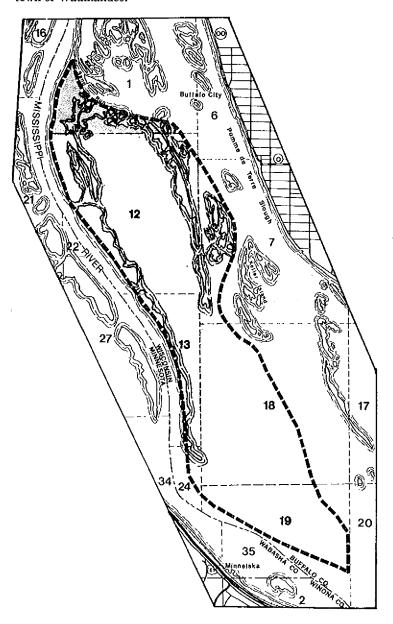
NR 11.031 Duck closed area; trapping permitted. A closed season is established in the following areas posted with department signs. No person may hunt any species of wild animal thereon during the open season on ducks established in s. NR 10.01 (1) (b), Legally killed or crippled game may be retrieved from such areas by dog or hand.

Register, January, 1989, No. 397

(1) Brown county. (a) Sensiba. Township 25 north, range 20 east, town of Suamico.

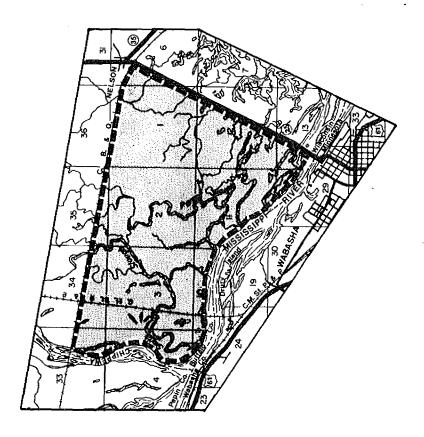


(2) BUFFALO COUNTY. (a) Lost Island (Pool 5). Township 20 north, range 12 west, town of Belvidere and township 20 north, range 13 west, town of Waumandee.

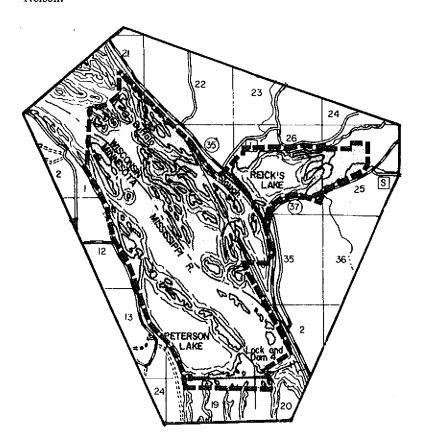


Register, January, 1989, No. 397

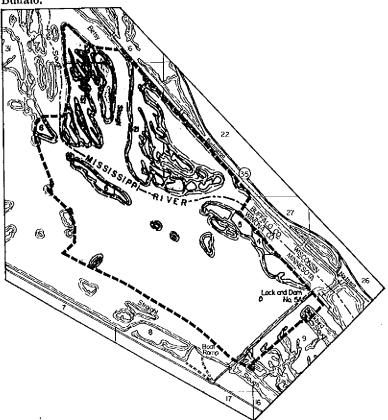
(b) Nelson - Trevino (Pool 4). Township 22 north, range 13 west, and township 23 north, range 14 west, town of Nelson.



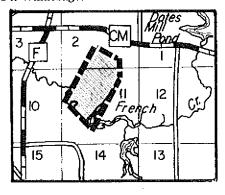
(c) Peterson's and Reich's Lake (Pool 4). Township 21 north, range 13 west, town of Alma, and township 22 north, range 13 west, town of Nelson.



(d) Winona pool (Pool 5). Township 19 north, range 12 west, town of Buffalo.



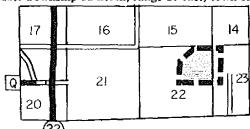
(3) COLUMBIA COUNTY. (a) French Creek. Township 13 north, range 9 east, town of Ft. Winnebago.



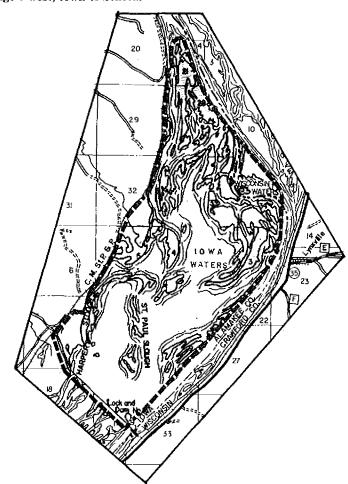
Register, January, 1989, No. 397

## 174 $_{ m NR~II}$ WISCONSIN ADMINISTRATIVE CODE

(b) Mud lake. Township 11 north, range 10 east, town of Lowville.

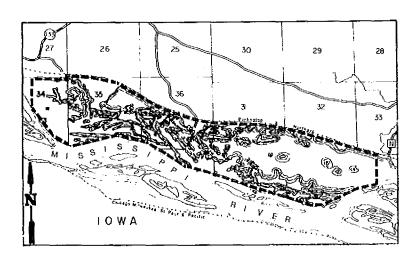


(4) CRAWFORD COUNTY. (a) Harpers slough (Pool 9). Township 9 north, range 6 west, town of Seneca.

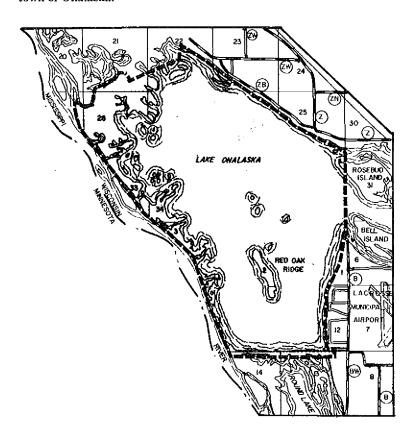


Register, January, 1989, No. 397

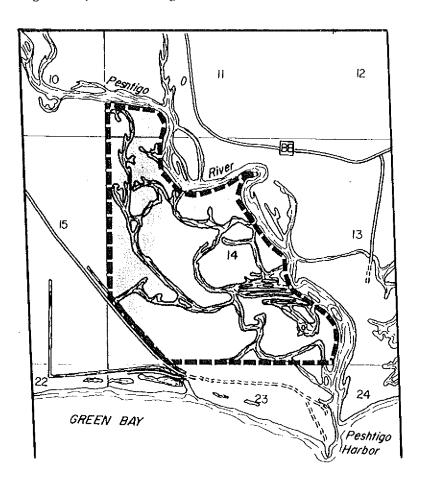
(5) Grant county. (a)  $Dago\ slough\ (Pool\ 11)$ . Township 2 north, range 4 west, town of Seneca.



(7) LA CROSSE COUNTY. (a) La Crosse (Pool 7). Township 16 north, range 8 west, town of Campbell, and township 17 north, range 8 west, town of Onalaska.



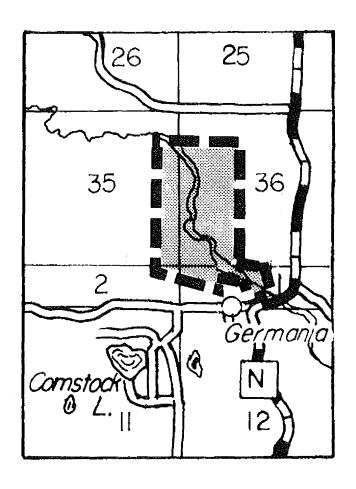
(8) MARINETTE COUNTY. (a) Peshtigo Harbor. Township 29 north, range 23 east, town of Peshtigo.



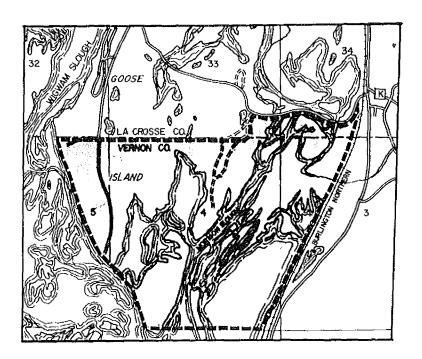
## 178 WISCONSIN ADMINISTRATIVE CODE

NR 11

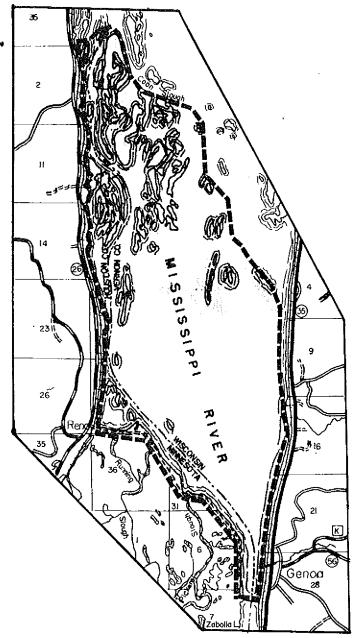
(9) MARQUETTE COUNTY. (a) Germania. Township 17 north, range 10 east, town of Crystal Lake.



(10) Vernon county. (a) Goose island (Pool 8). Township 14 north, range 7 west, town of Bergen.

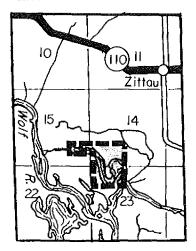


(b) Wisconsin island (Pool 8). Township 13 north, range 7 west, towns of Bergen and Genoa; and township 14 north, range 7 west, town of Bergen.



Register, January, 1989, No. 397

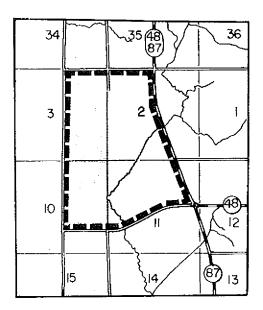
(11) WINNEBAGO COUNTY. (a) Wolf River. Township 20 north, range 14 east, town of Wolf River.



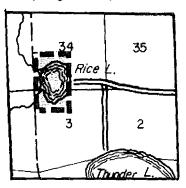
History: Cr. Register, October, 1982, No. 322, eff. 11-1-82; renum. (6) to be 11.041(1), Register, September, 1985, No. 357, eff. 10-1-85.

NR 11.04 Duck closed area; gun deer hunting permitted. A closed season is established in the following areas posted with department signs. No person may hunt or trap any species of wild animal thereon, except deer during periods established in s. NR 10.01 (3) (e), during the open season on ducks established in s. NR 10.01 (1) (b). Legally killed or crippled game may be retrieved from such areas by dog or hand.

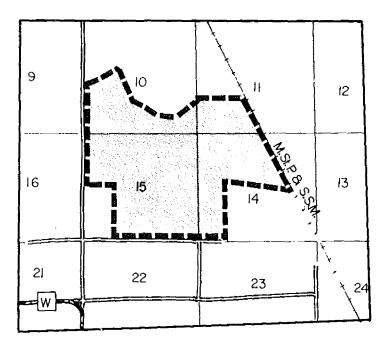
(1) Burnett county. (a) Fish Lake wildlife area. Township 37 north, range 19 west, town of Anderson.



(3) Oneida county. (a)  $\it Rice\ Lake.$  Township 38 north, range 10 east, and township 39 north, range 10 east, town of Three Lakes.



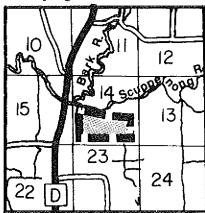
(4) Shawano county. (a) Navarino. Township 25 north, range 16 east, town of Navarino.



History: Cr. Register, October, 1982, No. 322, eff. 11-1-82; r. and recr. Register, March 1984, No. 339, eff. 4-1-84; r. (2), Register, September, 1984, No. 345, eff. 10-1-84; r. and recr. (5), Register, September, 1985, No. 357, eff. 10-1-85; renum. (5) to be NR 15.022 (11), Register, July, 1988, No. 391, eff. 8-1-88.

NR 11.041 Duck closed area; trapping and gun deer hunting permitted. A closed season is established in the following areas posted with department signs. No person may hunt any species of wild animal thereon, except deer during periods established in s. NR 10.01 (3) (e), during the open season on ducks established in s. NR 10.01 (1) (b). Legally killed or crippled game may be retrieved from such areas by dog or hand.

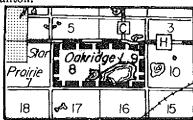
(1) JEFFERSON COUNTY. (a) Prince's Point. Township 5 north, range 15 east, town of Cold Spring.



History: Cr. Register, October, 1982, No. 322, eff. 11-1-82; renum. (1) to be (2), (1) renum. from 11.031(6), Register, September, 1985, No. 357, eff. 10-1-85; renum. (2) to be NR 11.042 (1), Register, October, 1986, No. 370, eff. 11-1-86.

NR 11.042 Duck closed area; trapping and deer hunting permitted. A closed season is established in the following areas posted with department signs. Trapping of furbearing mammals is permitted during established seasons. No person may hunt any species of wild animal, except deer during periods established in s. NR 10.01(3)(e) and (em), during the open season on ducks established in s. NR 10.01(1)(b). Legally killed or crippled game may be retrieved by dog or hand.

(1) St. Croix county. (a) Oakridge Lake. Township 31 north, range 17 west, town of Stanton.

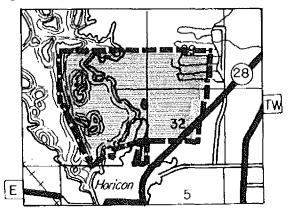


History: Cr. (intro.), (1) renum. from NR 11.041 (2), Register, October, 1986, No. 370, eff. 11-1-86.

Register, January, 1989, No. 397

NR 11.05 Migratory bird closed area; trapping permitted. A closed season is established in the following areas as posted with department signs and no person may hunt migratory birds thereon at any time. Legally killed or crippled game may be retrieved by dog or hand.

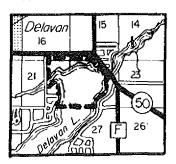
(1) Dodge county. (a)  $Horicon\ Marsh\ wildlife\ area.$  Township 12 north, range 16 east, town of Williamstown.



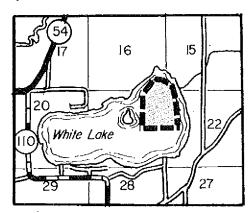
History: Cr. Register, October, 1982, No. 322, eff. 11-1-82; am. (intro.), Register, September, 1984, No. 345, eff. 10-1-84.

NR 11.06 Lake closed area; trapping permitted. A closed season is established in the following areas posted with department signs. No person may hunt or disturb waterfowl during the open seasons or disturb waterfowl during the open seasons on waterfowl established in s. NR 10.01 (1).

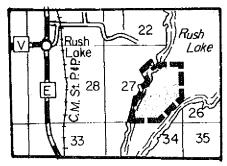
(1) Walworth County. (a)  $Delavan\ Lake$ . Township 2 north, range 16 east, town of Delavan.



(3) Waupaca county. (a) White Lake. Township 22 north, range 13 east, town of Royalton.



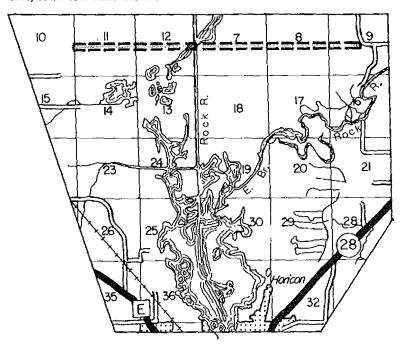
(4) Winnebago county. (a)  $Rush\ Lake$ . Township 17 north, range 14 east, town of Rushford.



History: Cr. Register, October, 1982, No. 322, eff. 11-1-82; r. (2), Register, September, 1985, No. 357, eff. 10-1-85.

NR 11.07 Waterfowl retrieving zone. A closed season is established in the following areas posted with department signs. No person may hunt or trap any species of wild animal thereon, except deer hunting during the periods established in s. NR 10.01 (3) (e), during the open seasons on waterfowl established in s. NR 10.01 (1). Legally killed or crippled waterfowl may be retrieved by dog or hand.

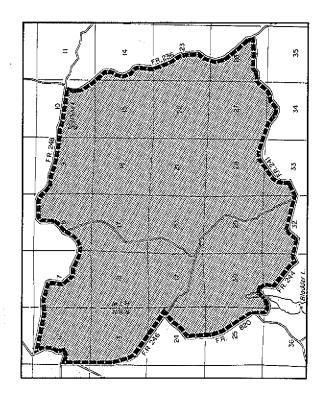
(1) Dodge county. (a)  $Horicon\ Marsh.$  Township 12 north, range 16 east, town of Williamstown.



History: Cr. Register, October, 1982, No. 322, eff. 11-1-82.

NR 11.08 Sharp-tailed grouse closed area. A closed season is established in the following areas as posted with department signs and no peson may hunt sharp-tailed grouse at any time.

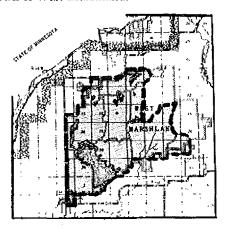
(1) BAYFIELD COUNTY. (a) Moguah barrons. Township 48 north, range 7 west, towns of Barksdale and Washburn and township 48 north, range 8 west, town of Tripp.



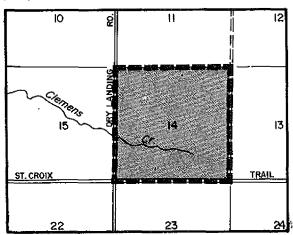
Register, January, 1989, No. 397

D 11

(1) Burnett county. (a)  $Crex\ Meadows$ . Township 39 north, range 18-19 west, town of West Marshland.



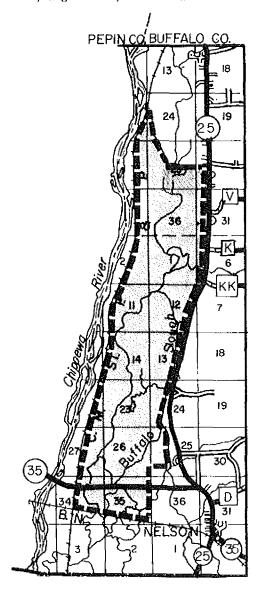
(b) Namekagon barrons. Township 42 north, Range 14 west, town of Blaine (east).



History: Cr. Register, October, 1982, No. 322, eff. 11-1-82; cr. (1) (b), Register, July, 1987, No. 379, eff. 8-1-87; renum. (1) to be (2), cr. (1), Register, July, 1988, No. 391, eff. 8-1-88.

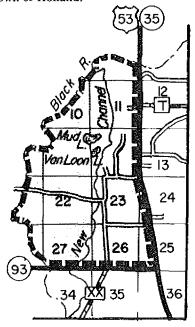
NR 11.09 Beaver/otter closed area. A closed season is established in the following areas posted with department signs. No person may trap beaver or otter thereon at any time.

(1) BUFFALO COUNTY. (a) Tiffany wildlife area. Township 23 north, range 13 west, town of Nelson; township 23 north, range 14 west, town of Nelson; township 24 north, range 13 west, town of Maxville; and township 24 north, range 14 west, town of Maxville.



Register, January, 1989, No. 397

(2) LA CROSSE COUNTY. (a) Van Loon wildlife area. Township 18 north, range 8 west, town of Holland.

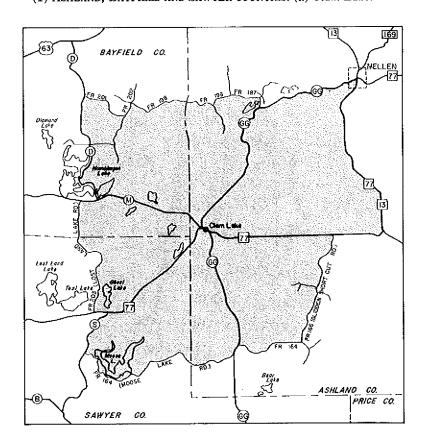


History: Cr. Register, October, 1982, No. 322, eff. 11-1-82; am. (intro.), Register, July, 1985, No. 355, eff. 8-1-85.

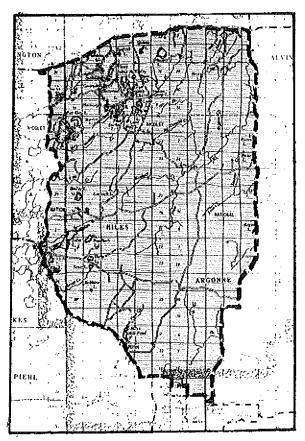
NR 11.10 Fisher/marten closed area. A closed season is established in the following area posted with department signs. No person may trap any species of wild animal thereon at any time, except beaver, otter, muskrat and mink may be trapped with wet sets during the open seasons established in s. NR 10.04 (4).

# 192 $$_{\rm NR\,II}$$ WISCONSIN ADMINISTRATIVE CODE

(1) ASHLAND, BAYFIELD AND SAWYER COUNTIES. (a) Clam Lake.



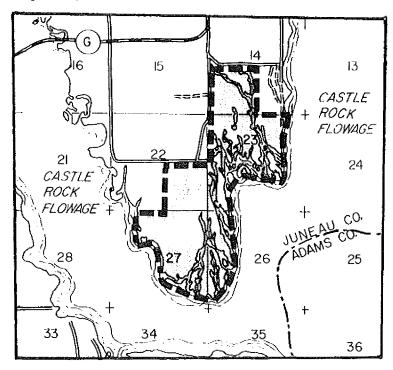
## (2) FOREST, ONEIDA AND VILAS COUNTIES. (a) Pine River.



History: Cr. Register, October, 1982, No. 322, eff. 11-1-82; r. and recr. (1), Register, September, 1984, No. 345, eff. 10-1-84.

NR 11.11 Deer closed area; trapping permitted. A closed season is established in the following areas posted with department signs. No person may hunt any species of wild animal thereon, except waterfowl during periods established in s. NR 10.01 (1), during the open gun deer season established in s. NR 10.01 (3) (e). In addition, a closed season is established for archery hunting of deer beginning the Saturday immediately following the close of gun deer season and continuing through December 31.

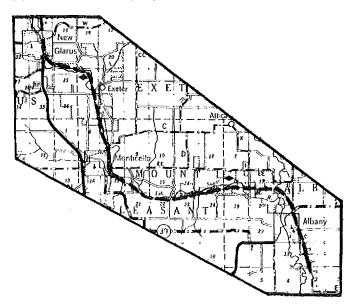
(1) JUNEAU COUNTY. (a) Buckhorn wildlife area. Township 17 north, range 4 east, town of Germantown.



History: Cr. Register, October, 1982, No. 322, eff. 11-1-82.

NR 11.12 State trail closed areas. A closed season is established on the following areas as posted with department signs. No person may hunt or trap any species of wild animal thereon beginning February 1 and continuing through the Friday preceding the Saturday nearest October 17, both dates inclusive.

(1) GREEN COUNTY. (a) Sugar River state trail.

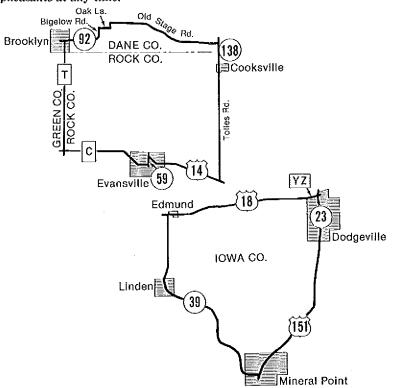


History: Cr. Register, October, 1982, No. 322, eff. 11-1-82; am. Register, March, 1984, No. 339, eff. 4-1-84,

NR 11.13 Public lands closed area. A closed season is established in areas posted with department signs within the exterior limits of public hunting grounds, state wildlife areas and other state-owned or leased lands administered for game management purposes. No person may hunt or trap any species of wild animals on these grounds, areas or lands.

History: Cr. Register, October, 1982, No. 322, eff. 11-1-82.

NR 11.14 Pheasant closed area. A closed season is established in the following areas as posted with department signs and no person may hunt pheasants at any time.



History: Cr. Register, October, 1988, No. 394, eff. 11-1-88.