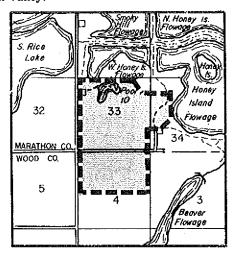
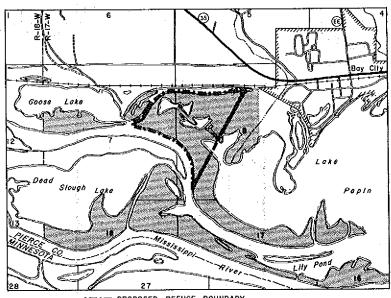
(2) MARATHON AND WOOD COUNTIES. (a) Mead. Township 25 north, range 5 east, town of Milladore and township 26 north, range 5 east, town of Green Valley.



(3) Pierce county. (a) $\it Mike\ Young.$ Township 24 north, range 17 west, town of Isabelle.

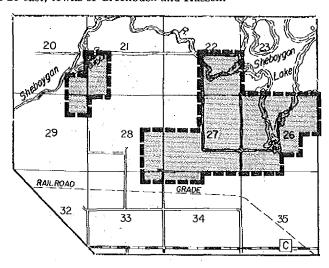


PROPOSED REFUGE BOUNDARY

Register, October, 1985, No. 358

NR 15

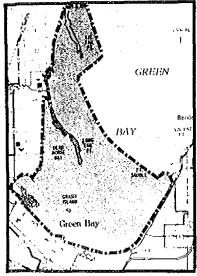
(4) Sheboygan County. (a) Sheboygan Marsh. Township 16 north, range 20 east, towns of Greenbush and Russell.



History: Cr. Register, September, 1984, No. 345, eff. 10-1-84; renum. (3) to be (4), cr. (3), Register, October, 1985, No. 358, eff. 3-1-86.

NR 15.03 No entry wildlife refuge, rookeries and special areas. A wildlife refuge is established in the following areas when posted with department signs and no person may enter upon such area for any reason from April 1 through September 15.

(1) Brown county. (a) Lower Green Bay.



Register, October, 1985, No. 358

(2) Buffalo county. (a) Whitman Dam. Township 20 north, range 12 west, town of Milton.

