


(1) COLUMBIA COUNTY. (a) Pine Island. Township 12 north, range 8 east, town of Caledonia.

History: 1-2-56; (see note); r. and recr. Register, October 1982, No. 322, eff. 11-1-82.

Note: For a complete history of NR 15.02 prior October, 1982 see the history to NR 15.02 as it appeared as released in the August, 1981 Register.

NR 15.021 No entry game refuge (Nov. 15 - Dec. 31). A game refuge is established in the following areas when posted with department signs and no person may hunt waterfowl at any time or enter such areas from November 15 through December 31.

(1) WAUSHARA COUNTY. (a) Greenwood. Township 19 north, range 8 east, town of Hancock.



Register, September, 1984, No. 345

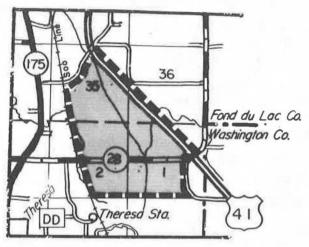
WISCONSIN ADMINISTRATIVE CODE

NR 15

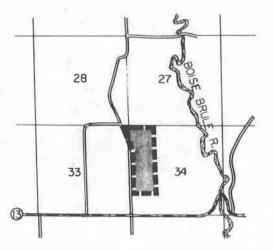
170

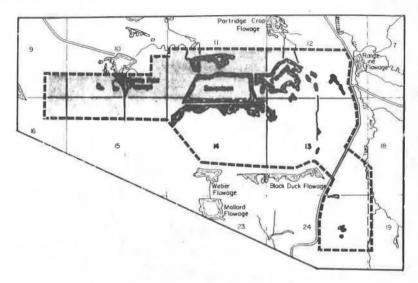
NR 15.022 No entry game refuge except gun deer. A game refuge is established in the following areas when posted with department signs and no person may hunt waterfowl at any time, or enter such areas for any reason from October 1 through November 30 except to hunt deer during the open season for hunting deer established in s. NR 10.01 (3) (e), trapping by permit in the area described in sub. (5), and except for the retrieval of legally killed or crippled game in posted retrieval zones.

(1) DODGE COUNTY. (a) Theresa Marsh. Township 12 north, range 17 east, town of Theresa, and township 13 north, range 17 east, town of Lomira.



(2) DOUGLAS COUNTY. (a) Brule river. Township 49 north, range 10 west, town of Cloverland.



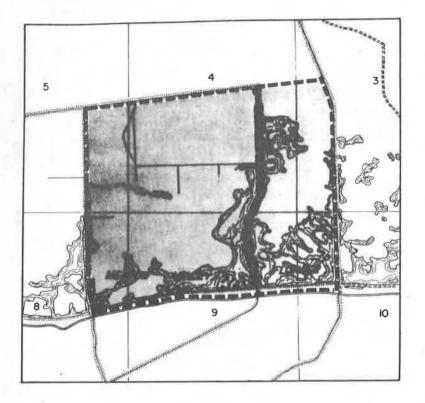


(3) JACKSON COUNTY. (a) Dike 17. Township 21 north, range 2 west, town of Millston.

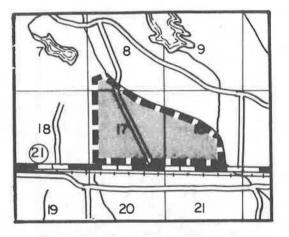
Register, September, 1984, No. 345

172 WISCONSIN ADMINISTRATIVE CODE

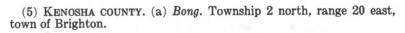
(4) JUNEAU COUNTY. (a) Meadow Valley. Township 20 north, range 2 east, town of Kingston.

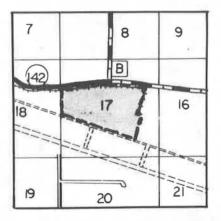


NATURAL RESOURCES



(b) Necedah. Township 18 north, range 3 east, town of Necedah.

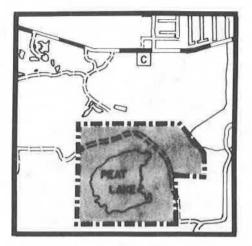




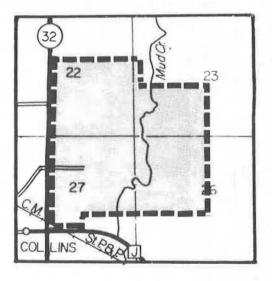
174 WISCONSIN ADMINISTRATIVE CODE

NR 15

(b) Peat Lake. Township 1 north, range 20 east, town of Salem.



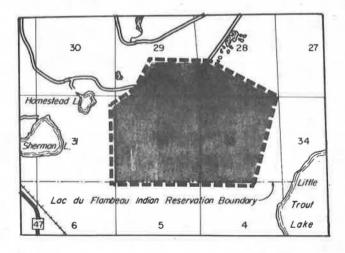
(6) MANITOWOC COUNTY. (a) Collins Marsh. Township 19 north, range 21 east, town of Rockland.



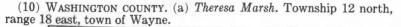


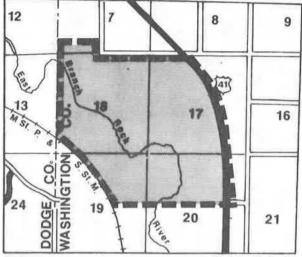
(7) RACINE COUNTY. (a) Dover. Township 3 north, range 20 east, town of Dover.

(9) VILAS COUNTY. (a) Powell Marsh. Township 42 north, range 5 east, town of Manitowish Waters.



Register, September, 1984, No. 345

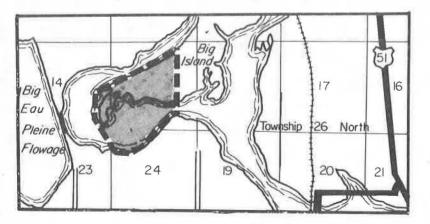




History: Cr. (intro. par.), (1) renum. from NR 15.02 (49), Register, September, 1979, No. 285, eff. 10-1-79; r. and recr. Register, October, 1982, No. 322, eff. 11-1-82; am. (intro.), Register, August, 1984, No. 344, eff. 9-1-84; r. (8) and (11), Register, September, 1984, No. 345, eff. 10-1-84.

NR 15.023 No entry game refuge (Oct. 1 - Nov. 15). A game refuge is established in the following areas when posted with department signs. No person may hunt waterfowl at any time, or enter such areas for any reason from October 1 through November 15 except for the retrieval of legally killed or crippled game in posted retrieval zones.

(1) MARATHON COUNTY. (a) Beans Eddy. Township 26 north, range 6 east, town of Bergen.



176