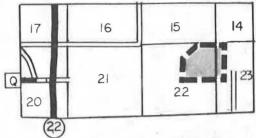
NATURAL RESOURCES

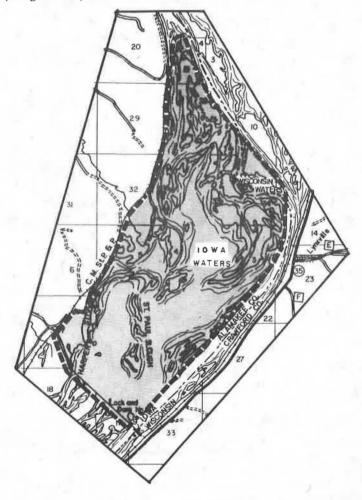
139

NR 11

(b) Mud lake. Township 11 north, range 10 east, town of Lowville.



(4) Crawford county. (a) Harpers slough (Pool 9). Township 9 north, range 6 west, town of Seneca.



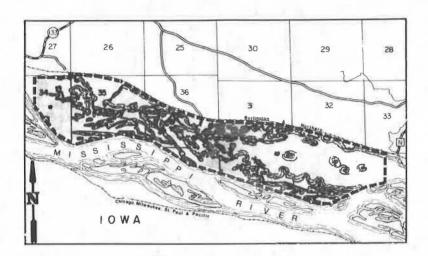
Register, October, 1982, No. 322

WISCONSIN ADMINISTRATIVE CODE

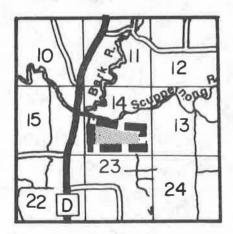
NR 11

140

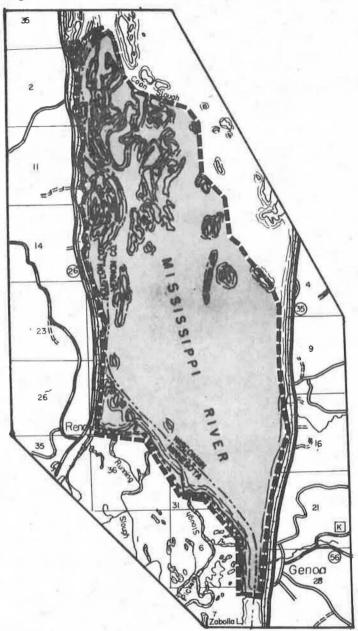
(5) Grant county. (a) Dago slough (Pool 11). Township 2 north, range 4 west, town of Seneca.



(6) Jefferson county. (a) Prince's Point. Township 5 north, range 15 east, town of Cold Spring.



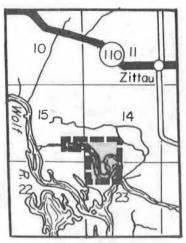
(b) Wisconsin island (Pool 8). Township 13 north, range 7 west, towns of Bergen and Genoa; and township 14 north, range 7 west, town of Bergen.



Register, October, 1982, No. 322

NR 11

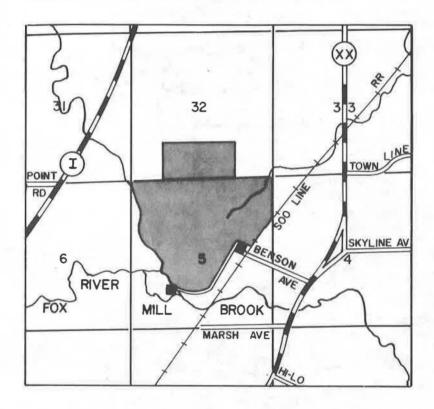
(11) WINNEBAGO COUNTY. (a) Wolf River. Township 20 north, range 14 east, town of Wolf River.



History: Cr. Register, October, 1982, No. 322, eff. 11-1-82.

NR 11.04 Duck closed area; gun deer hunting permitted. A closed season is established in the following areas posted with department signs. No person may hunt or trap any species of wild animal thereon, except deer during periods established in s. NR 10.01 (3) (e), during the open season on ducks established in s. NR 10.01 (1) (b). Legally killed or crippled game may be retrieved from such areas by dog or hand.

(5) WAUKESHA COUNTY. (a) Vernon wildlife area. Township 5 north, range 18 and 19 east, town of Muckwonago.

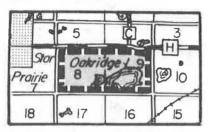


History: Cr. Register, October, 1982, No. 322, eff. 11-1-82; r. and recr. Register, March 1984, No. 339, eff. 4-1-84; r. (2), Register, September, 1984, No. 345, eff. 10-1-84.

NR 11.041 Duck closed area; trapping and gun deer hunting permitted. A closed season is established in the following areas posted with department signs. No person may hunt any species of wild animal thereon, except deer during periods established in s. NR 10.01 (3) (e), during the open season on ducks established in s. NR 10.01 (1) (b). Legally killed or crippled game may be retrieved from such areas by dog or hand.

NR 11

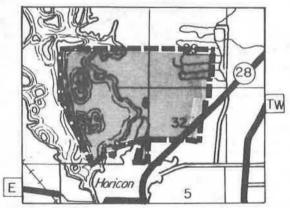
(1) St. Croix county. (a) Oakridge Lake. Township 31 north, range 17 west, town of Stanton.



History: Cr. Register, October, 1982, No. 322, eff. 11-1-82.

NR 11.05 Migratory bird closed area; trapping permitted. A closed season is established in the following areas as posted with department signs and no person may hunt migratory birds thereon at any time. Legally killed or crippled game may be retrieved by dog or hand.

(1) Dodge county. (a) *Horicon Marsh wildlife area*. Township 12 north, range 16 east, town of Williamstown.

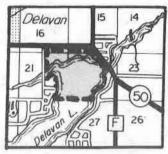


History: Cr. Register, October, 1982, No. 322, eff. 11-1-82; am. (intro.), Register, September, 1984, No. 345, eff. 10-1-84.

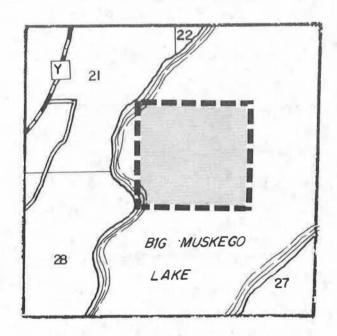
NR 11.06 Lake closed area; trapping permitted. A closed season is established in the following areas posted with department signs. No person may hunt or disturb waterfowl during the open seasons or disturb waterfowl during the open seasons on waterfowl established in s. NR 10.01 (1).

NR 11

(1) Walworth county. (a) Delavan Lake. Township 2 north, range 16 east, town of Delavan.



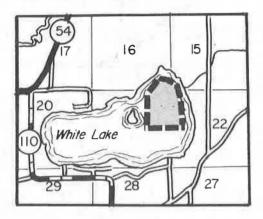
(2) WAUKESHA COUNTY. (a) Big Muskego Lake. Township 5 north, range 20 east, town of Muskego.



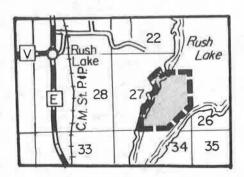
152-2 WISCONSIN ADMINISTRATIVE CODE

NR 11

(3) WAUPACA COUNTY. (a) White Lake. Township 22 north, range 13 east, town of Royalton.



(4) Winnebago county. (a) $Rush\ Lake$. Township 17 north, range 14 east, town of Rushford.



History: Cr. Register, October, 1982, No. 322, eff. 11-1-82.

NR 11.07 Waterfowl retrieving zone. A closed season is established in the following areas posted with department signs. No person may hunt or trap any species of wild animal thereon, except deer hunting during the periods established in s. NR 10.01 (3) (e), during the open seasons on waterfowl established in s. NR 10.01 (1). Legally killed or crippled waterfowl may be retrieved by dog or hand.