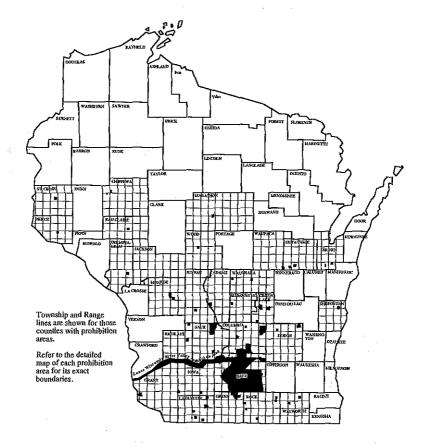
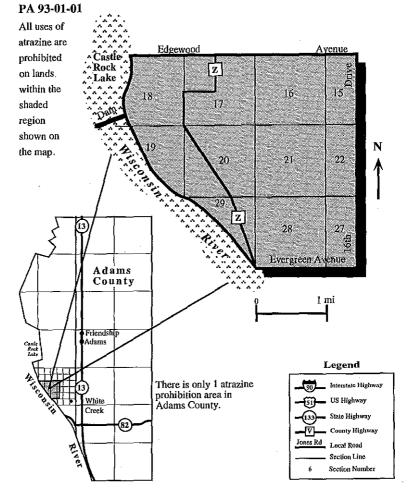
APPENDIX

ATRAZINE USE PROHIBITION AREAS

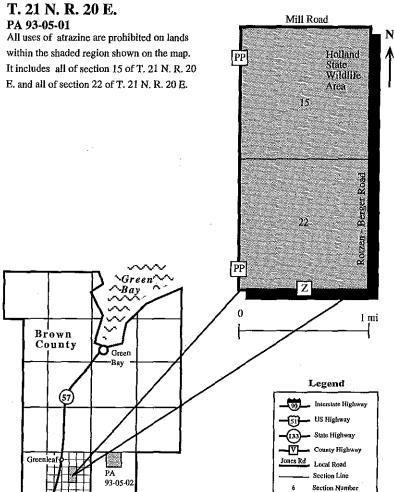
Appendix A. Atrazine Prohibition Areas



Adams County Town of Quincy T. 16 N. R. 4-5 E.

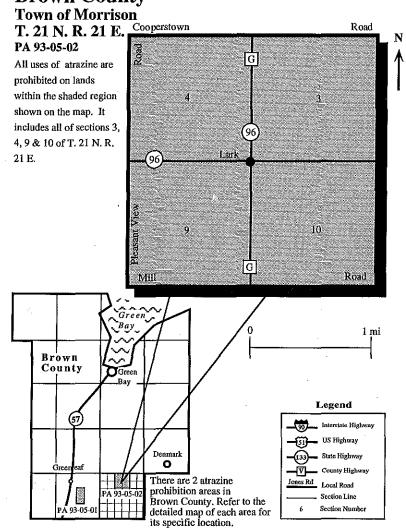


Brown County Town of Holland



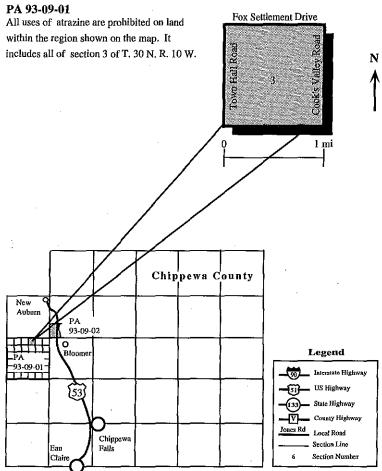
There are 2 atrazine prohibition areas in Brown County. Refer to the detailed map of each area for its specific location.

Brown County

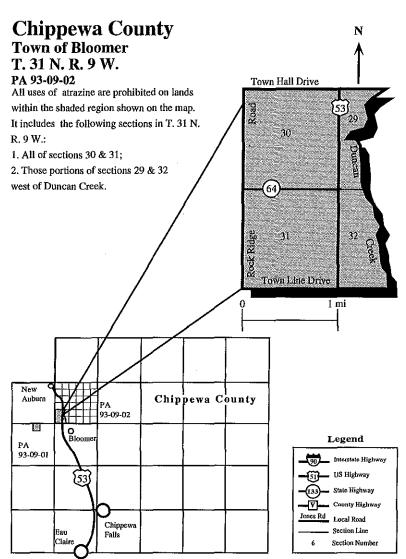


Chippewa County Towns of Auburn

& Cooks Valley
T. 30 N. R. 10 W.



There are 2 atrazine prohibition areas in Chippewa County. Refer to the detailed map of each area for its specific location.

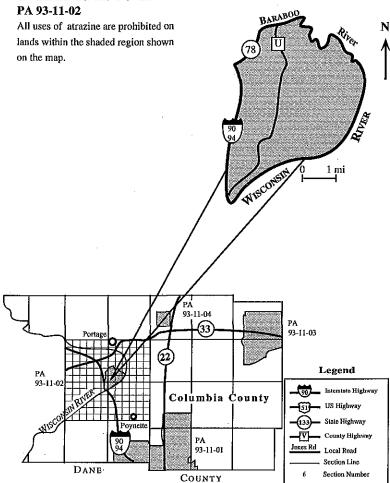


There are 2 atrazine prohibition areas in Chippewa County. Refer to the detailed map of each area for its specific location.

Columbia County Towns of Arlington, Leeds, Hampden, & Lowville T. 10 N. R. 9-11 É. T. 11 N. R. 10 E. King Rd. PA 93-11-01 All uses of atrazine are prohibited on lands within the shaded region shown on the map. North Arlington 51 Smokey Hollow Rd. Dane -Columbia Co. Line PΑ 93-11-04 Columbia County 33 93-11-03 Legend Interstate Highway US Highway 93-11-02 State Highway County Highway rlington Jones Rd Local Road North 93-11-01 Section Line Columbus Section Number DANE COUNTY

There are 4 atrazine prohibition areas in Columbia County. Refer to the detailed map of each area for its specific location.

Columbia County Town of Caledonia T. 11-12 N. R. 8-9 E.



There are 4 atrazine prohibition areas in Columbia County. Refer to the detailed map of each area for its specific location.

AGRICULTURE, TRADE & CONSUMER PROTECTION 212-3

Columbia County Towns of Courtland & Randolph T. 12-13 N. R. 12 E. Blaecae Rd. PA 93-11-03 N All uses of atrazine are prohibited on DODGE-COLUMBIA CO. LINE lands within the shaded region shown on 14 16 15 13 the map. Priesland 20 23 24 25 35 33 34 36 Randolpho Cambria 2. 10 93-11-04 93-11-03 Randolph Legend Interstate Highway US Highway Columbia County 93-11-02 State Highway County Highway Jones Rd PA Local Road 93-11-01 Section Line Columbus Section Number

COUNTY
There are 4 atrazine prohibition areas in Columbia County.
Refer to the detailed map of each area for its specific location.

DANE

Columbia County

Town of Marcellon T. 13 N. R. 10 E.

PA 93-11-04

All uses of atrazine are prohibited on lands within the shaded region shown on the map. It includes all of sections 16, 17 20 & 21 of T. 13 N. R. 10 E. 16 17 Starr Rd. 22 20 21 1 mi 93-11-04 Marcellon 93-11-03 Randolph Legend (33 Interstate Highway Columbia County PΑ US Highway 93-11-02 State Highway County Highway Jones Rd Local Road Section Line 93-11-01 Columbus Section Number DANE

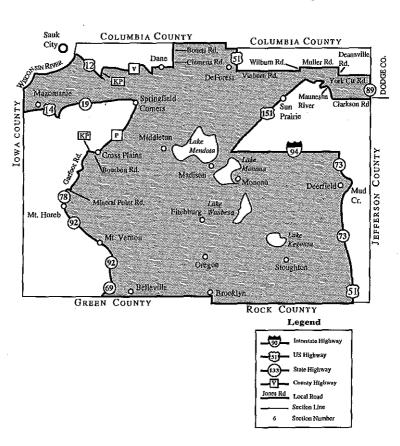
COUNTY
There are 4 atrazine prohibition areas in Columbia County. Refer to the detailed map of each area for its specific location.

AGRICULTURE, TRADE & CONSUMER PROTECTION 212-5

Dane County PA 93-13-01

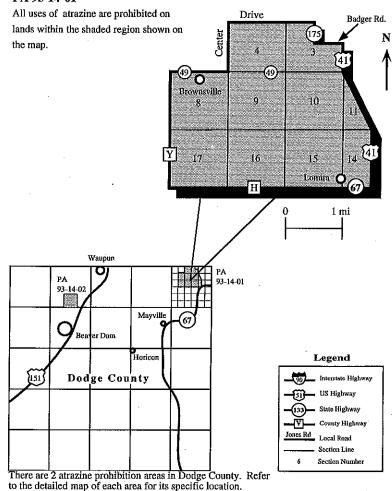
All uses of atrazine are prohibited on lands within the shaded region shown on the map.





Dodge County Town of Lomira T. 13 N. R. 17 E.

PA 93-14-01



AGRICULTURE, TRADE & CONSUMER PROTECTION 212-7

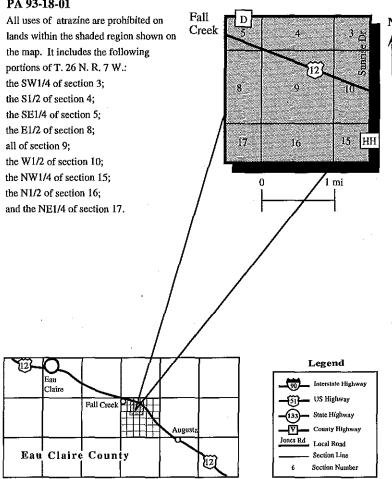
Dodge County Town of Trenton

T. 13 N. R. 14 E. PA 93-14-02 Laurel Hill Road All uses of atrazine are prohibited on lands within the shaded region shown on the map. It includes all of sections 27, 28, 33 & 34 of T. 13 N. R. 14 E. Redwood Road 1 mi Waupun PΑ 93-14-01 PA 93-14-02 Legend [151 Dodge County Interstate Highway US Highway State Highway There are 2 atrazine prohibition areas in Dodge County Highway County. Refer to the detailed Local Road map of each area for its Section Line specific location. Section Number

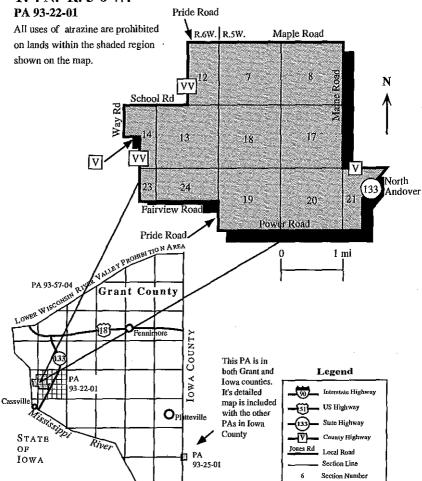
Eau Claire County Town of Lincoln

T. 26 N. R. 7 W.

PA 93-18-01

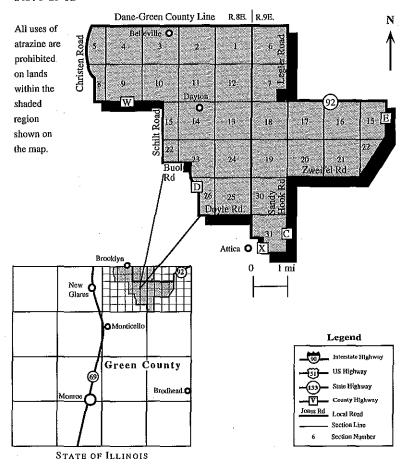


Grant County Town of Glen Haven T. 4 N. R. 5-6 W.

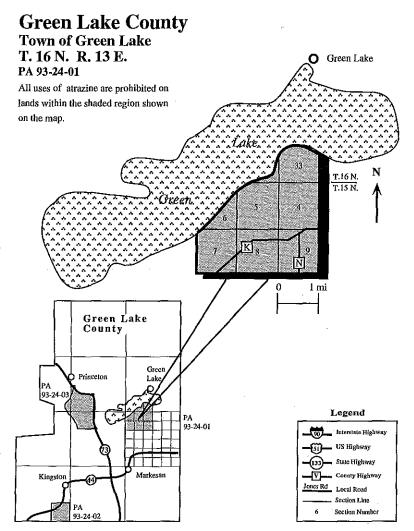


There are 3 atrazine prohibition areas in Grant County including the Lower Wisconsin River Valley. Refer to the detailed map of each area for its specific location.

Green County Towns of Exeter & Brooklyn T. 4 N. R. 8-9 E. PA 93-23-01



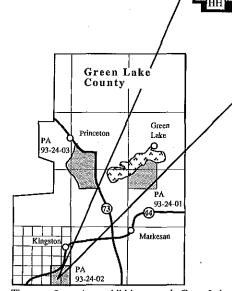
AGRICULTURE, TRADE & CONSUMER PROTECTION 212-11 $_{\mathrm{Ag}\ 30}^{2}$



There are 3 atrazine prohibition areas in Green Lake County. Refer to the detailed map of each area for its specific location.

Green Lake County Town of Kingston T. 14 N. R. 11 E.

PA 93-24-02
All uses of atrazine are prohibited on lands within the shaded region shown on the map. It includes sections 25, 26, 35 and 36 of T. 14 N. R. 11 E.



Legend

Interstate Highway

US Highway

US Highway

County Highway

Local Road

Section Line

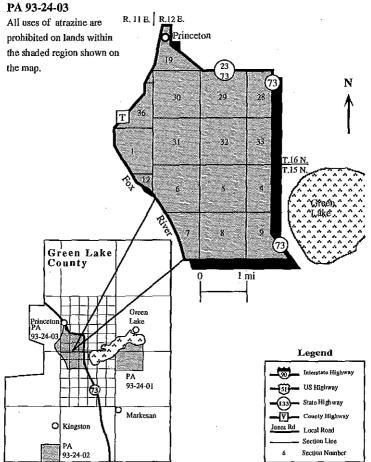
6 Section Number

1 mi

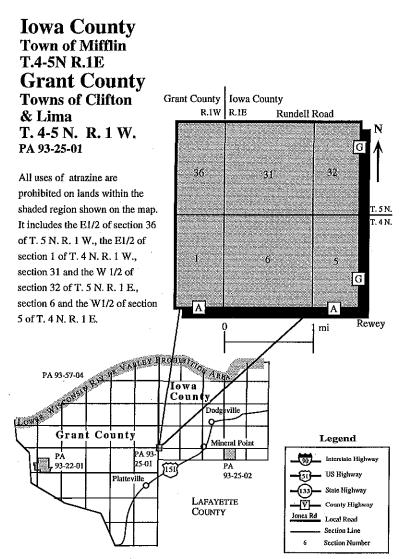
HH

There are 3 atrazine prohibition areas in Green Lake County. Refer to the detailed map of each area for its specific location.

Green Lake County Town of Princeton T. 15-16 N. R. 11-12 E.



There are 3 atrazine prohibition areas in Green Lake County. Refer to the detailed map of each area for its specific location.



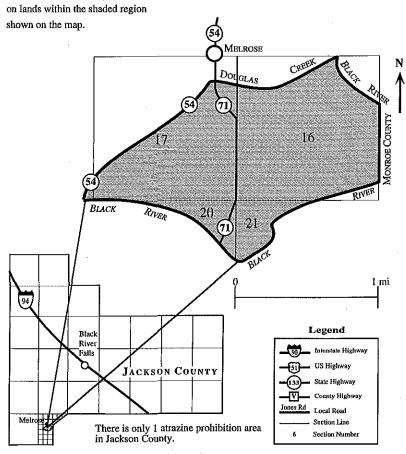
There are 3 atrazine prohibition areas in Iowa County including the Lower Wisconsin River Valley. Refer to the detailed map of each area for its specific location.

Iowa County Town of Waldwick T. 4 N. R. 4 E. PA 93-25-02 All uses of atrazine are prohibited on lands D within the shaded region shown on the **Fownline Road** map. It includes all of Pleasant View Rd sections 5, 6, 7 & 8 of T. 4 N. R. 4 E. Rock Branch Road O Waldwick 1 mi PA 93-57-04 Legend Iowa County Interstate Highway Dodgeville US Highway State Highway County Highway PA 93-Mineral Local Road 25-01 Point 93-25-02 Section Line 0 Section Number

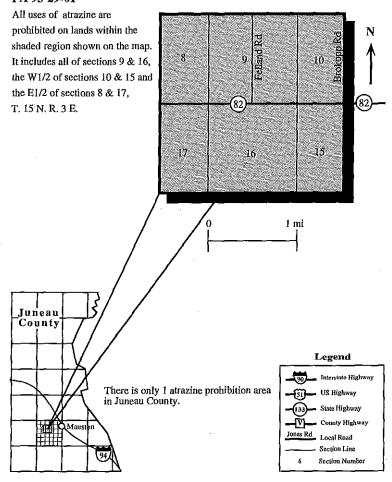
There are 3 atrazine prohibition areas in Iowa County including the Lower Wisconsin River Valley. Refer to the detailed map of each area for its specific location.

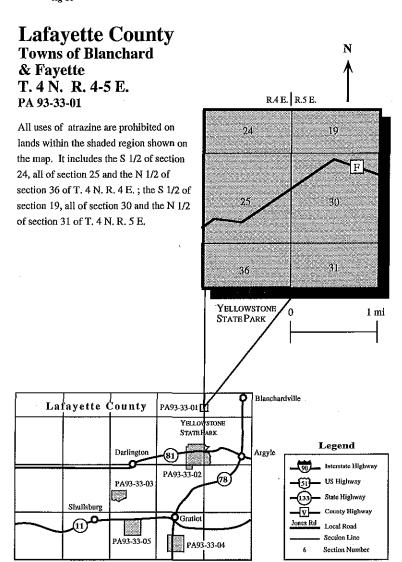
Jackson County Town of Melrose T. 19 N. R. 5 W. PA 93-27-01

All uses of atrazine are prohibited



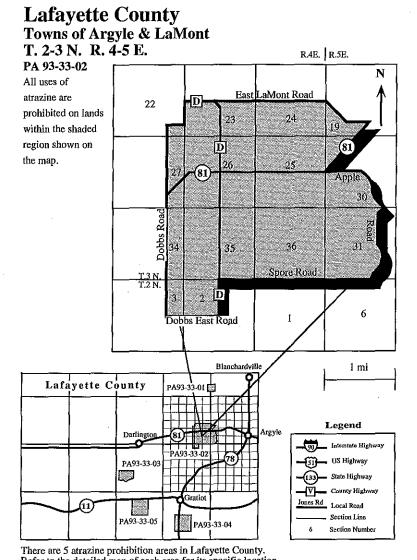
Juneau County Town of Lindina T. 15 N. R. 3 E. PA 93-29-01



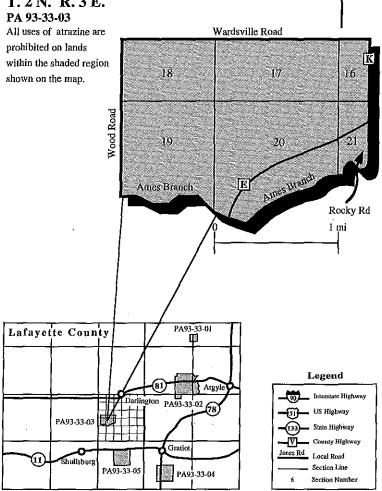


There are 5 atrazine prohibition areas in Lafayette County. Refer to the detailed map of each area for its specific location.

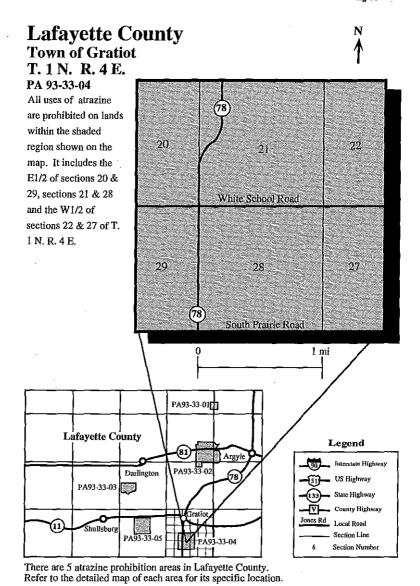
AGRICULTURE, TRADE & CONSUMER PROTECTION 212-19

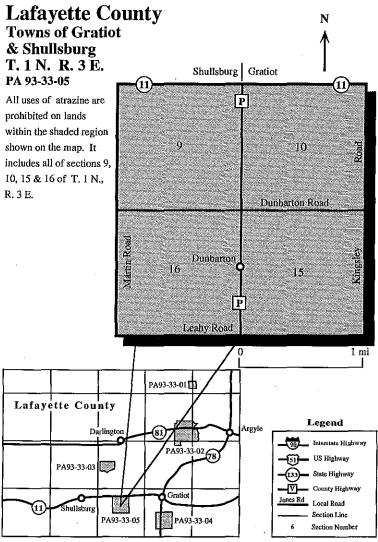




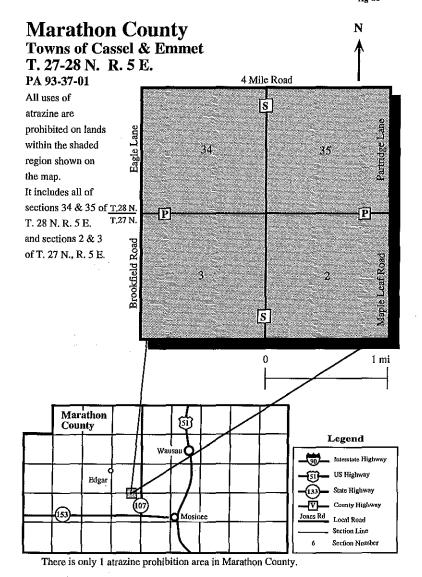


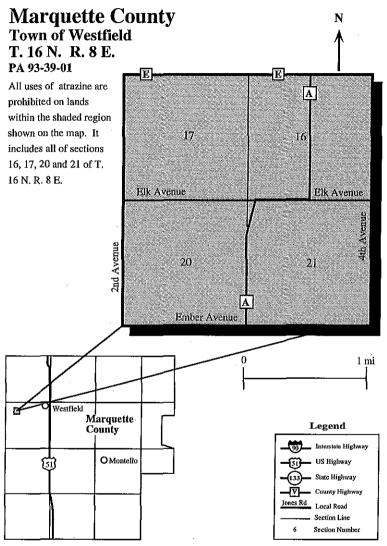
There are 5 atrazine prohibition areas in Lafayette County. Refer to the detailed map of each area for its specific location.





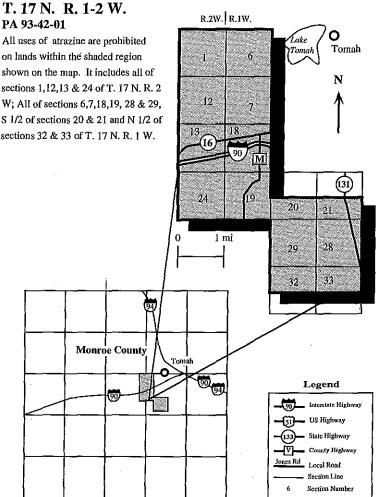
There are 5 atrazine prohibition areas in Lafayette County. Refer to the detailed map of each area for its specific location.

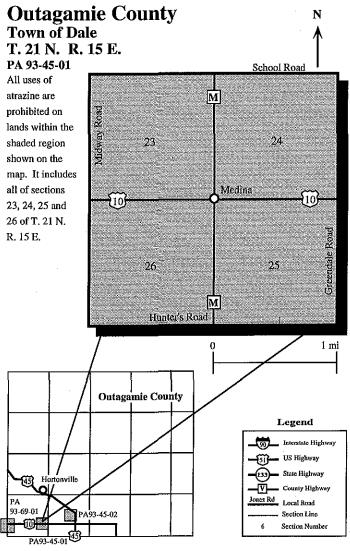




There is only 1 atrazine prohibition area in Marquette County.

Monroe County Towns of Adrian & Tomah



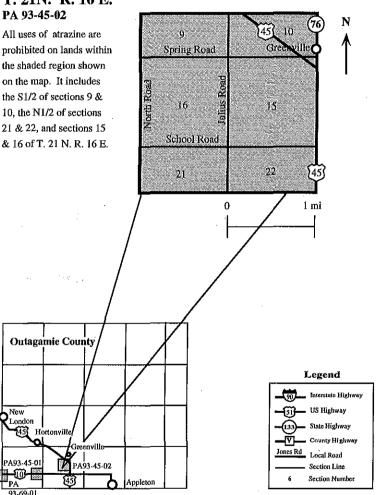


There are 3 atrazine prohibition areas in Outagamie County. PA 93-69-01 also is in Waupaca County. Refer to the detailed map of each area for its specific location.

Outagamie County

Town of Greenville T. 21N. R. 16 E.

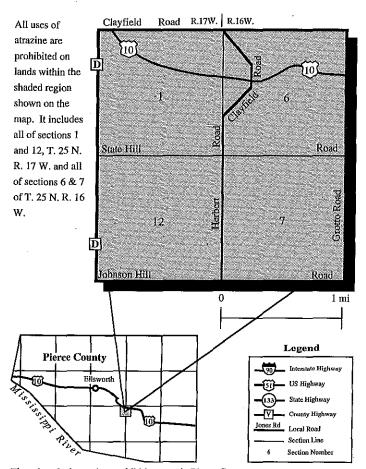
on the map. It includes the S1/2 of sections 9 & 10, the N1/2 of sections



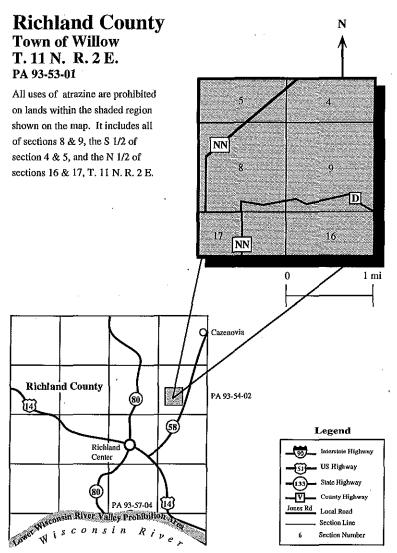
There are 3 atrazine prohibition areas in Outagamie County. PA 93-69-01 also is in Waupaca County. Refer to the detailed map of each area for its specific location.

Pierce County Towns of Hartland & Salem T. 25 N. R. 16-17 W. PA 93-48-01

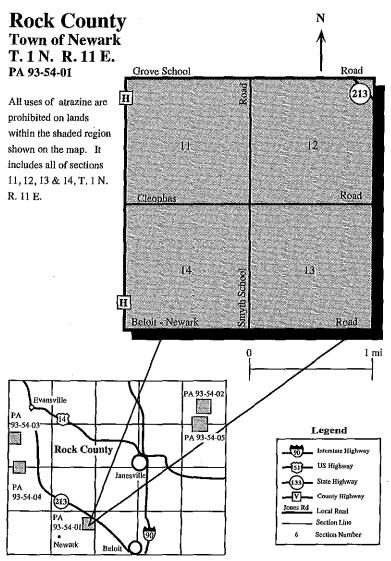




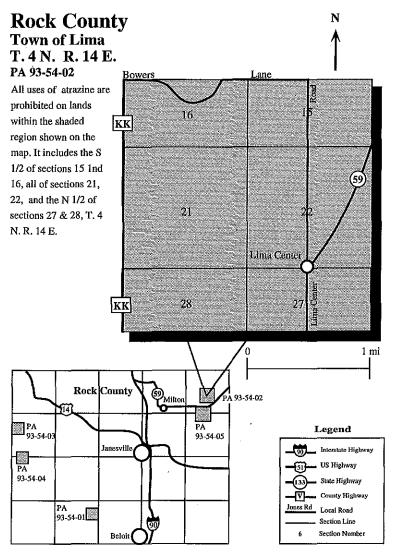
There is only 1 atrazine prohibition area in Pierce County.



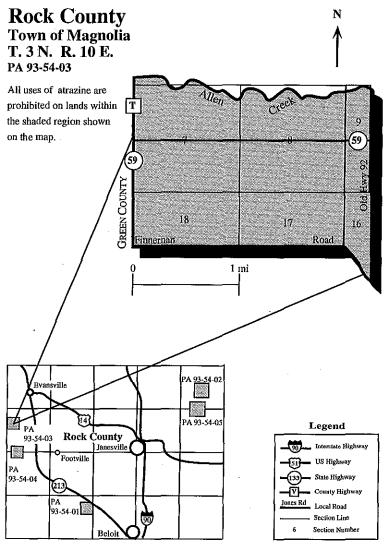
There are 2 atrazine prohibition areas in Richland County, including the Lower Wisconsin River Valley Prohibition Area.



There are 5 atrazine prohibition areas in Rock County. Refer to the detailed map of each area for its specific location.

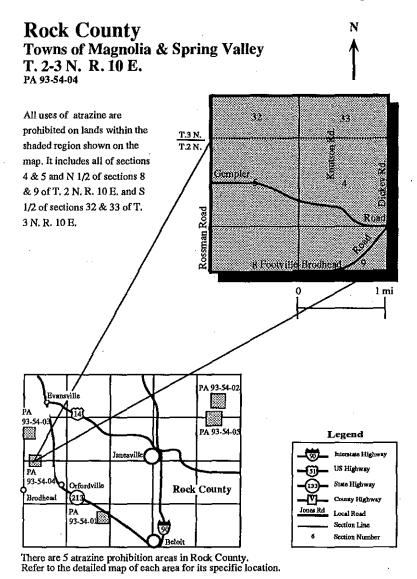


There are 5 atrazine prohibition areas in Rock County. Refer to the detailed map of each area for its specific location.

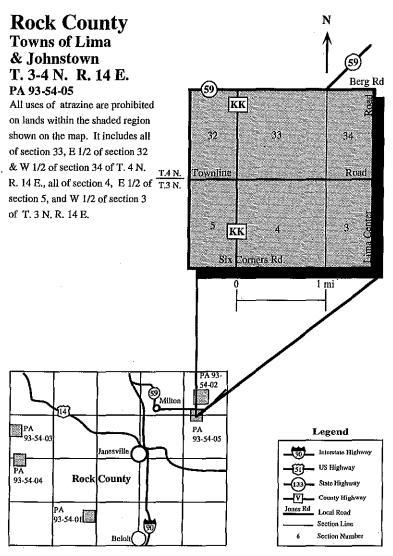


There are 5 atrazine prohibition areas in Rock County. Refer to the detailed map of each area for its specific location.

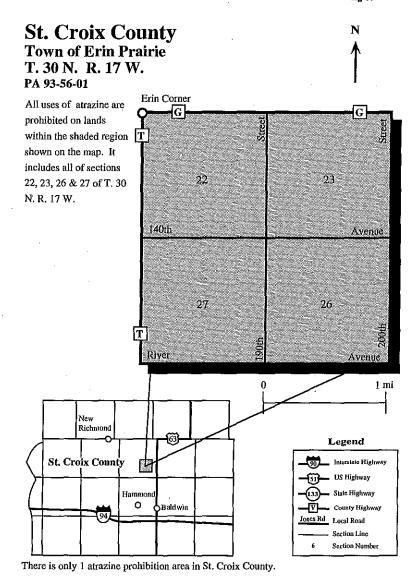
AGRICULTURE, TRADE & CONSUMER PROTECTION 212-33 $_{\rm Ag~30}$







There are 5 atrazine prohibition areas in Rock County. Refer to the detailed map of each area for its specific location.



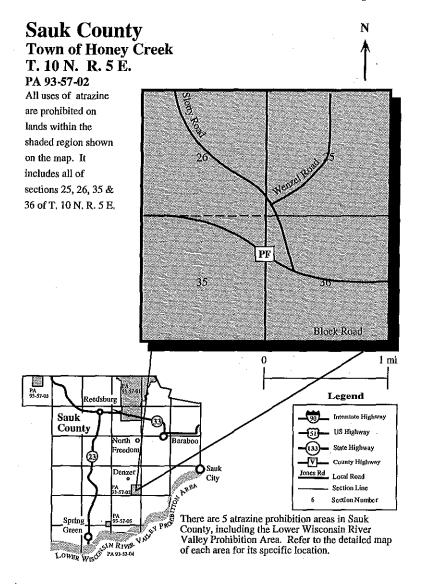
Sauk County

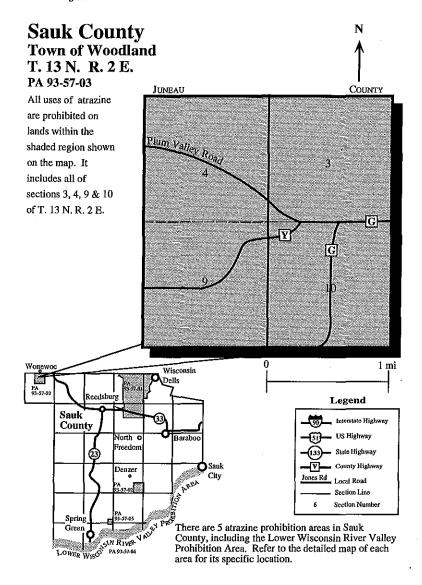
Towns of Dellona, Delton & Excelsior T. 12 N. R. 5 E.

T. 13 N. R. 5-6 E.

PA 93-57-01 Wisconsin R.5E. R.6E. JUNEAU CO. River JUNEAU CO. 10 12 7 All uses of atrazine 11 are prohibited on lands Wisconsin Dells Town Hall Road 14 13 18. within the shaded 15 16 region shown on the 23 22 19 map. 24 Lake Delton 28 27 26 25 Turtle Road 34 35 33... 36 Briar Bluff Rd-T.13 N. T.12 N. Vogel Rd: Rd. 2 N. Reedsburg Rd. Lake Virginia Rd 10 11 12 15 14 13 16 Hogsback Road 1 mi Legend Interstate Highway Sauk There are 5 atrazine County prohibition areas in Sauk US Highway County, State Highway including the Lower LOMER WAXON PA 93-572 County Highway Wisconsin River Valley Prohibition Area. Jones Rd Local Road Refer to the detailed map of Section Line each area for its specific Section Number location.

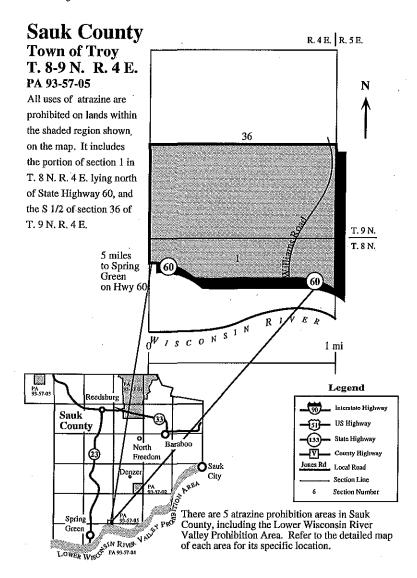
AGRICULTURE, TRADE & CONSUMER PROTECTION 212-37



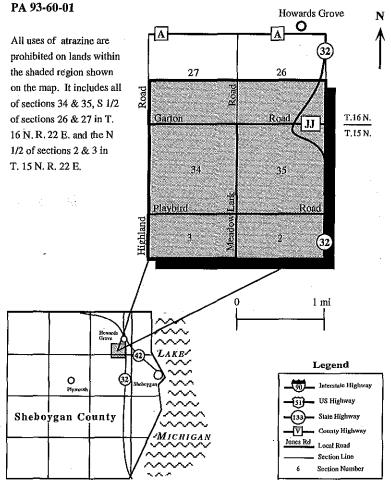


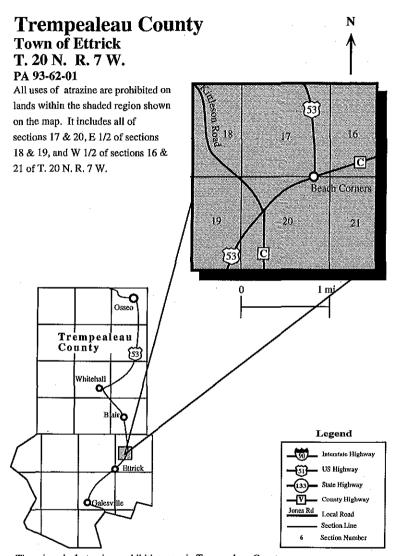
Lower Wisconsin River Valley Atrazine Prohibition Area PA 93-57-04

"Lower Wisconsin river valley" means the river terraces and flood plain on either side of the Wisconsin river, downstream of the state highway 60 bridge at Prairie du Sac and upstream of the confluence of the Wisconsin and Mississippi rivers.



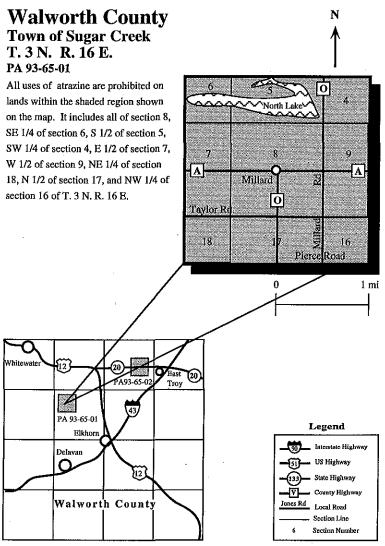
Sheboygan County Towns of Sheboygan Falls & Herman T. 15-16 N. R. 22 E.



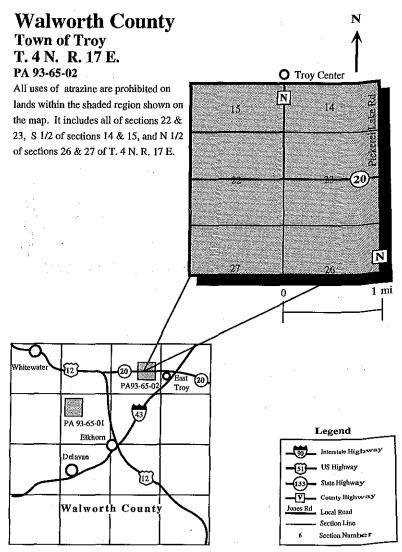


There is only 1 atrazine prohibition area in Trempealeau County.

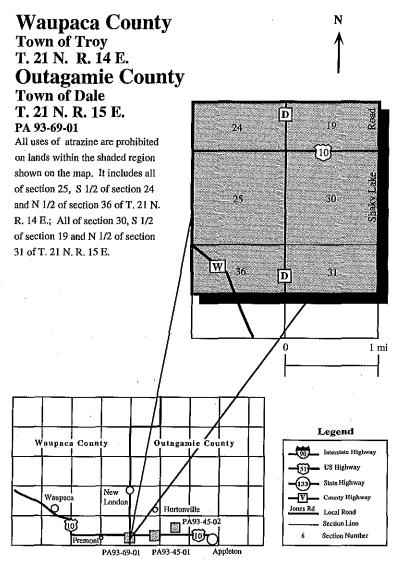
AGRICULTURE, TRADE & CONSUMER PROTECTION 212-43



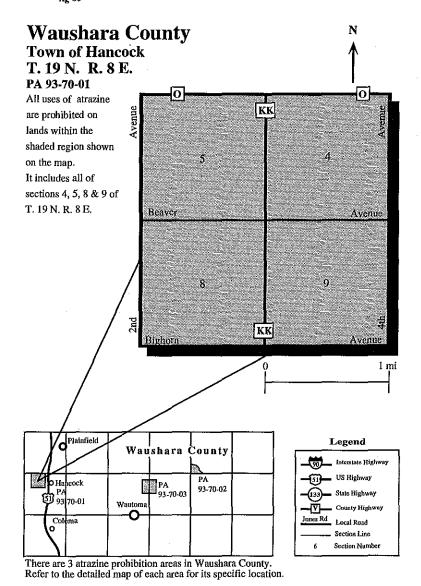
There are 2 atrazine prohibition areas in Walworth County, Refer to the detailed map of each area for its specific location.



There are 2 atrazine prohibition areas in Walworth County. Refer to the detailed map of each area for its specific location.



There is only 1 atrazine prohibition area in Waupaca County. A portion of it also is in Outagamie County.

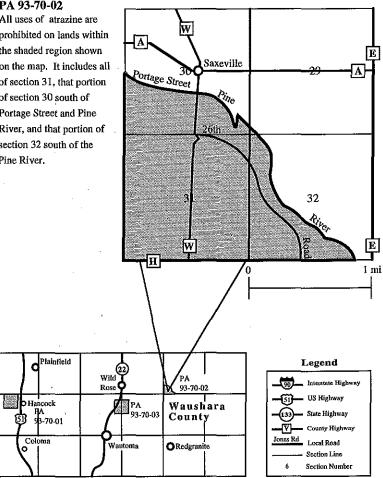


Waushara County

Town of Saxeville T. 20 N. R. 12 E.

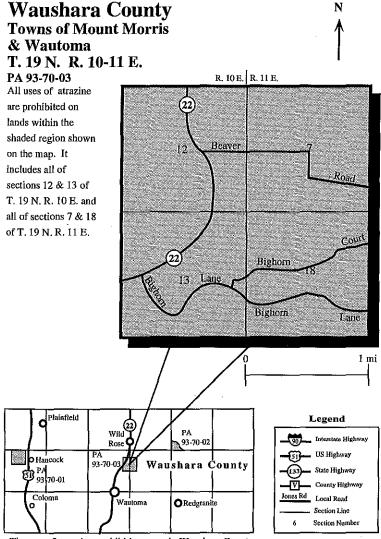
PA 93-70-02

All uses of atrazine are prohibited on lands within the shaded region shown on the map. It includes all of section 31, that portion of section 30 south of Portage Street and Pine River, and that portion of section 32 south of the Pine River.

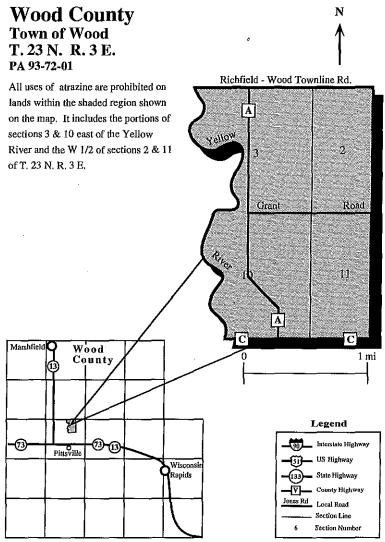


There are 3 atrazine prohibition areas in Waushara County. Refer to the detailed map of each area for its specific location.

WISCONSIN ADMINISTRATIVE CODE



AGRICULTURE, TRADE & CONSUMER PROTECTION 212-49



There is only 1 atrazine prohibition area in Wood County.