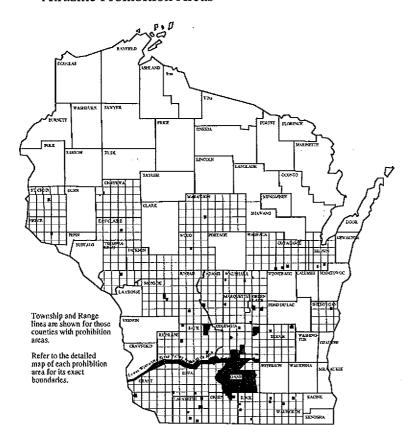
207

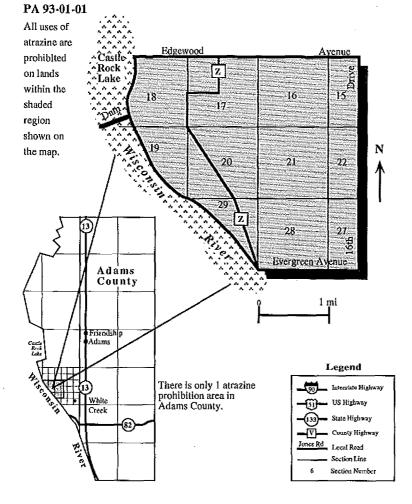
APPENDIX

ATRAZINE USE PROHIBITION AREAS

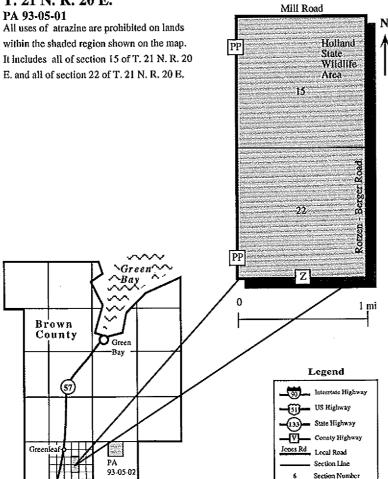
Appendix A. Atrazine Prohibition Areas



Adams County Town of Quincy T. 16 N. R. 4-5 E.

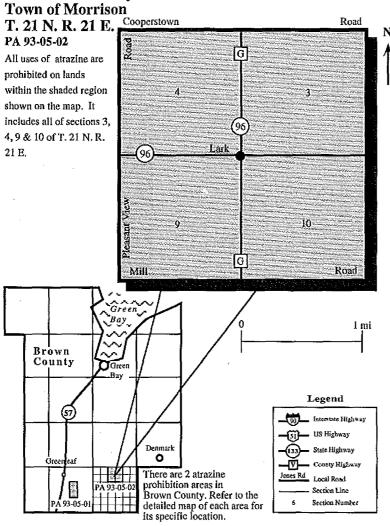


Brown County Town of Holland T. 21 N. R. 20 E.

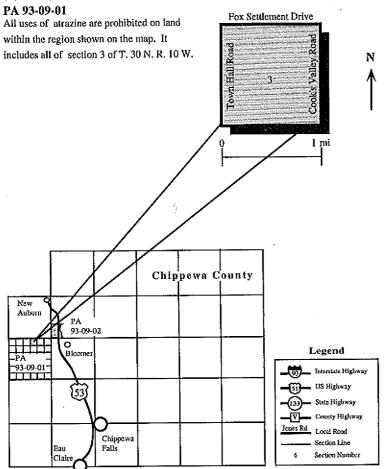


There are 2 atrazine prohibition areas in Brown County. Refer to the detailed map of each area for its specific location.

Brown County Town of Morrison

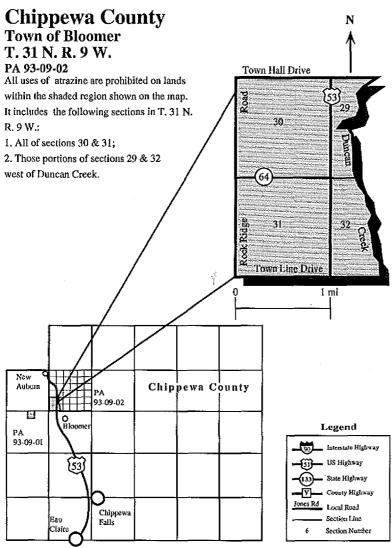


Chippewa County Towns of Auburn & Cooks Valley T. 30 N. R. 10 W.



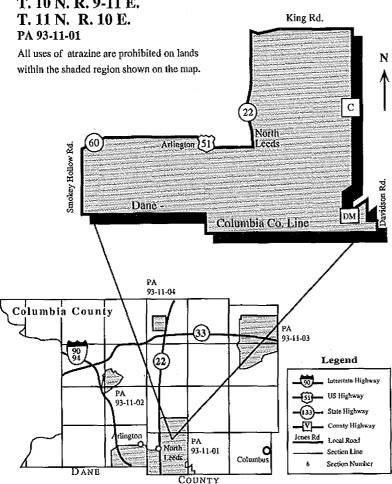
There are 2 atrazine prohibition areas in Chippewa County. Refer to the detailed map of each area for its specific location.





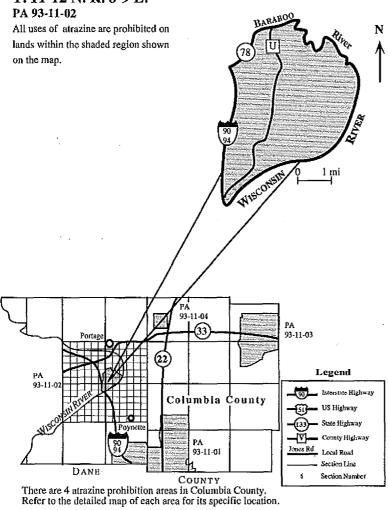
There are 2 atrazine prohibition areas in Chippewa County. Refer to the detailed map of each area for its specific location,

Columbia County Towns of Arlington, Leeds, Hampden, & Lowville T. 10 N. R. 9-11 E.



There are 4 atrazine prohibition areas in Columbia County. Refer to the detailed map of each area for its specific location.

Columbia County Town of Caledonia T. 11-12 N. R. 8-9 E.



AGRICULTURE, TRADE & CONSUMER PROTECTION $_{\rm Ag~30}$ 212-3

Columbia County Towns of Courtland & Randolph T. 12-13 N. R. 12 E. / Blaecae Rd. PA 93-11-03 10-All uses of atrazine are prohibited on DODGE-COLUMBIA CO. LINE lands within the shaded region shown on 15 the map. 24 22 Randolpho Legend Columbia County 93-11-02 PA 93-11-0[Section Line

COUNTY

There are 4 atrazine prohibition areas in Columbia County.

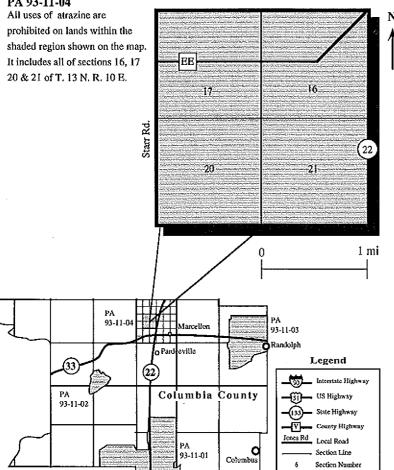
Refer to the detailed map of each area for its specific location.

Section Number

Columbia County Town of Marcellon

T. 13 N. R. 10 E.

PA 93-11-04



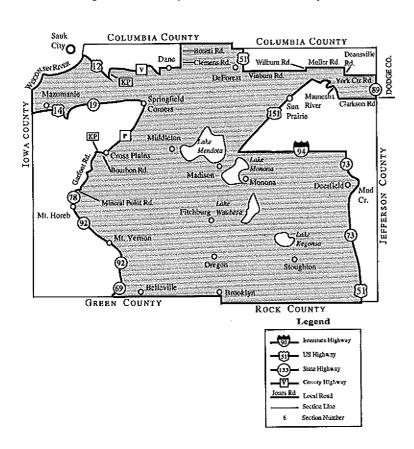
There are 4 atrazine prohibition areas in Columbia County.
Refer to the detailed map of each area for its specific location.

AGRICULTURE, TRADE & CONSUMER PROTECTION $_{\rm Ag~30}$ 212-5

Dane County PA 93-13-01

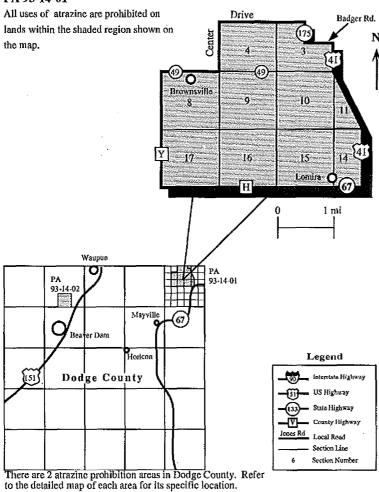
All uses of atrazine are prohibited on lands within the shaded region shown on the map.





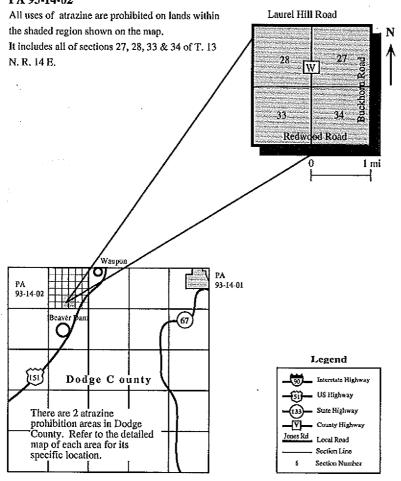
Dodge County Town of Lomira T. 13 N. R. 17 E.

PA 93-14-01

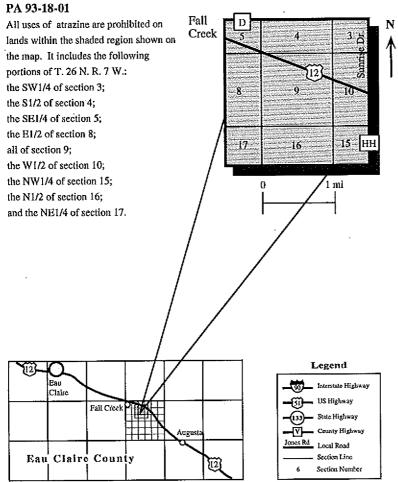


AGRICULTURE, TRADE & CONSUMER PROTECTION $_{\rm Ag~30}$ 212-7

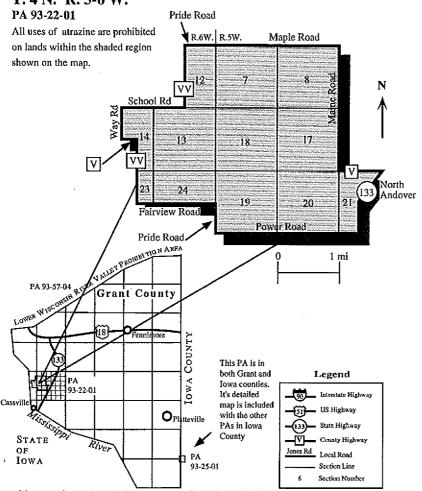
Dodge County Town of Trenton T. 13 N. R. 14 E. PA 93-14-02



Eau Claire County Town of Lincoln T. 26 N. R. 7 W.

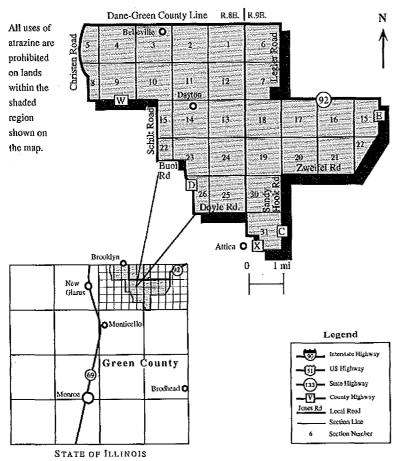


Grant County Town of Glen Haven T. 4 N. R. 5-6 W.

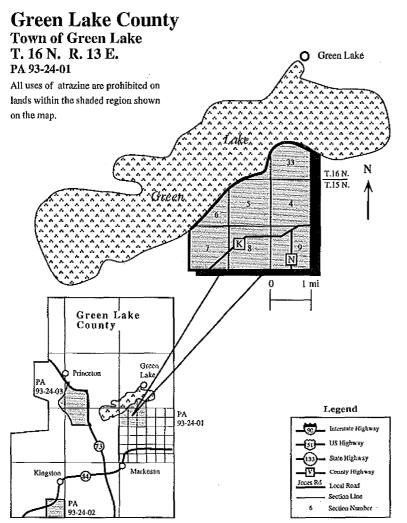


There are 3 atrazine prohibition areas in Grant County including the Lower Wisconsin River Valley. Refer to the detailed map of each area for its specific location.

Green County Towns of Exeter & Brooklyn T. 4 N. R. 8-9 E. PA 93-23-01



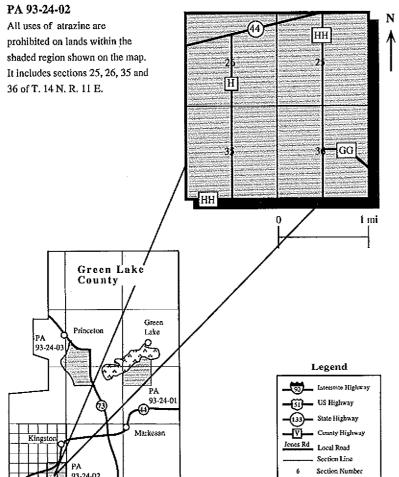
AGRICULTURE, TRADE & CONSUMER PROTECTION 212-11 $_{\mbox{\scriptsize Ag}}$ 30



There are 3 atrazine prohibition areas in Green Lake County. Refer to the detailed map of each area for its specific location.

212-12 Ag 30

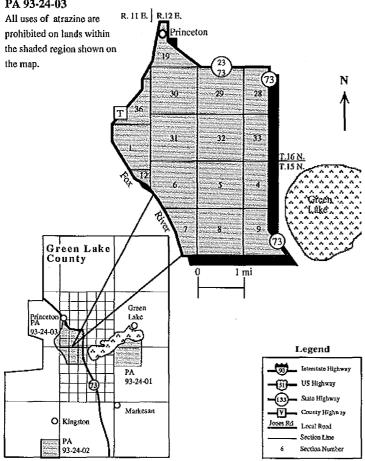
Green Lake County Town of Kingston T. 14 N. R. 11 E.



There are 3 atrazine prohibition areas in Green Lake County. Refer to the detailed map of each area for its specific location.


Green Lake County Town of Princeton T. 15-16 N. R. 11-12 E.

PA 93-24-03



There are 3 atrazine prohibition areas in Green Lake County. Refer to the detailed map of each area for its specific location.

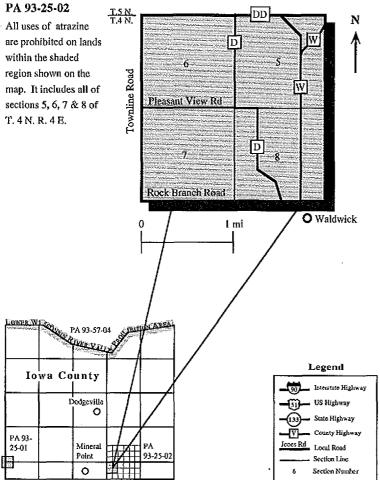
212-14 Ag 30



There are 3 atrazine prohibition areas in Iowa County including the Lower Wisconsin River Valley. Refer to the detailed map of each area for its specific location.

AGRICULTURE, TRADE & CONSUMER PROTECTION 212-15 $_{\mbox{\scriptsize Ag}\mbox{\scriptsize 30}}$

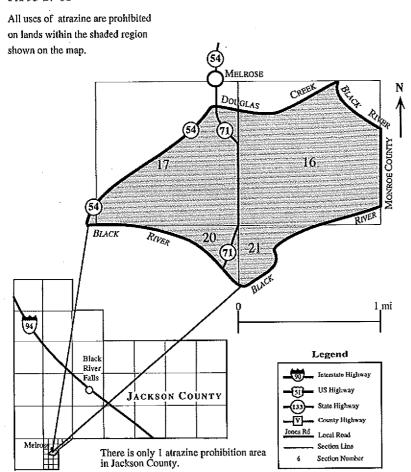
Iowa County Town of Waldwick T. 4 N. R. 4 E.



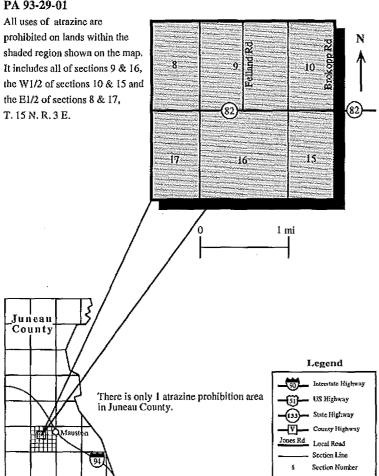
There are 3 atrazine prohibition areas in Iowa County including the Lower Wisconsin River Valley. Refer to the detailed map of each area for its specific location.

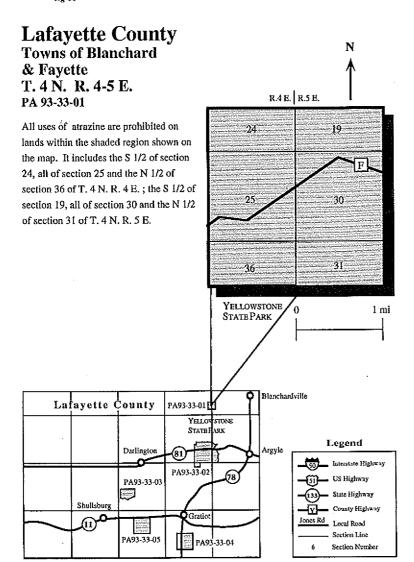
212-16 Ag 30

Jackson County Town of Melrose T. 19 N. R. 5 W. PA 93-27-01



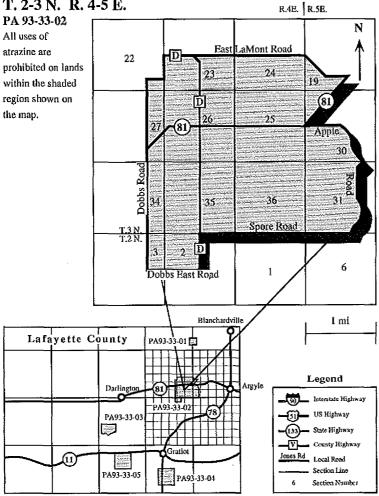
Juneau County Town of Lindina T. 15 N. R. 3 E. PA 93-29-01



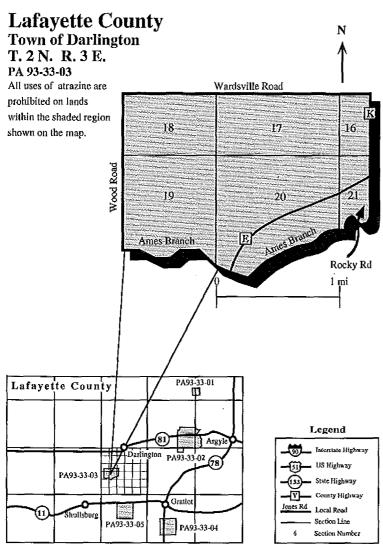


There are 5 atrazine prohibition areas in Lafayette County. Refer to the detailed map of each area for its specific location.

Lafayette County Towns of Argyle & LaMont T. 2-3 N. R. 4-5 E.



There are 5 atrazine prohibition areas in Lafayette County, Refer to the detailed map of each area for its specific location.

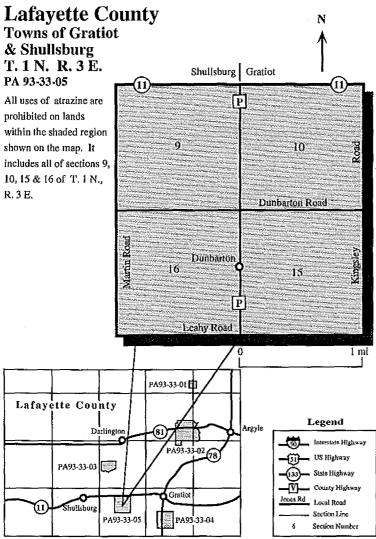


There are 5 atrazine prohibition areas in Lafayette County. Refer to the detailed map of each area for its specific location.

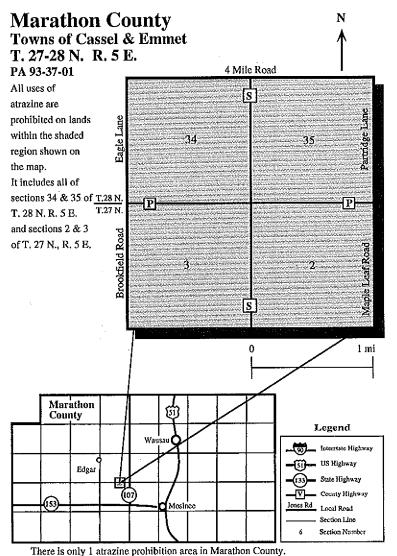
AGRICULTURE, TRADE & CONSUMER PROTECTION 212-21 $_{\mbox{\scriptsize Ag}}^{\mbox{\scriptsize 212-21}}$

Lafayette County Town of Gratiot T. 1 N. R. 4 E. PA 93-33-04 All uses of atrazine (78)are prohibited on lands within the shaded 20 22 region shown on the 21 map. It includes the , B1/2 of sections 20 & 29, sections 21 & 28 White School Road and the W1/2 of sections 22 & 27 of T. 1 N. R. 4 E. 28 27 29 South Prairie Road PA93-33-01 Lafayette County Legend Interstate Highway Darlington US Highway PA93-33-03 State Highway County Highway Local Road Section Line Section Number

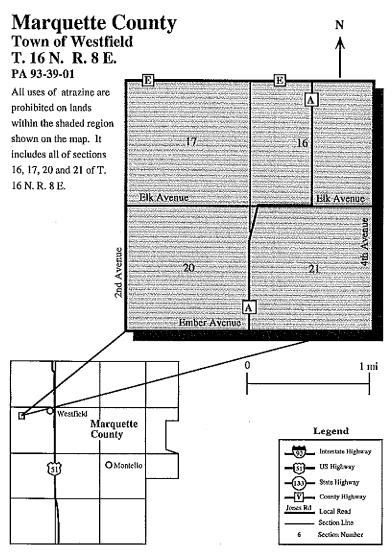
There are 5 atrazine prohibition areas in Lafayette County. Refer to the detailed map of each area for its specific location.



There are 5 atrazine prohibition areas in Lafayette County. Refer to the detailed map of each area for its specific location.

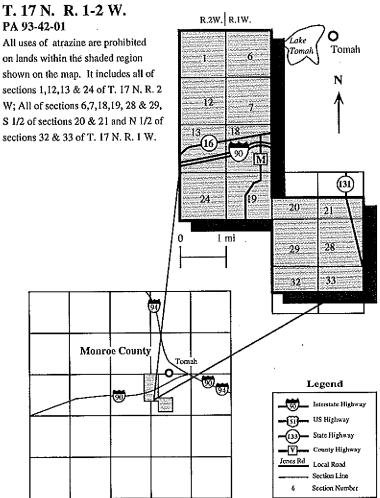


ricic is only 1 addenic promotion area in maration county

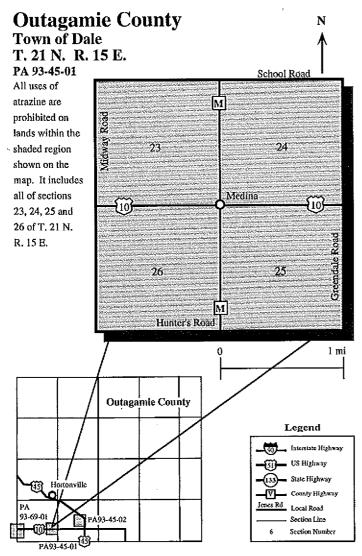


There is only 1 atrazine prohibition area in Marquette County.

Monroe County Towns of Adrian & Tomah T. 17 N. R. 1-2 W.



There is only 1 atrazine prohibition area in Monroe County.



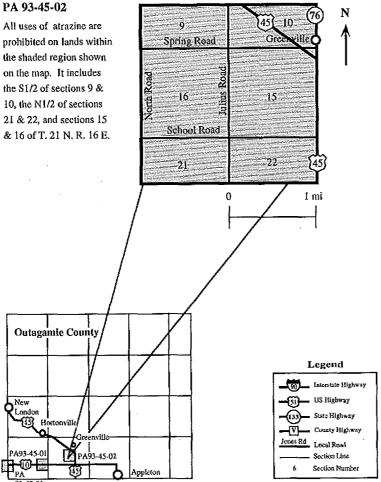
There are 3 atrazine prohibition areas in Outagamie County. PA 93-69-01 also is in Waupaca County. Refer to the detailed map of each area for its specific location.

Outagamie County Town of Greenville

T. 21N. R. 16 E.

PA 93-45-02

the shaded region shown on the map. It includes the S1/2 of sections 9 &10, the N1/2 of sections 21 & 22, and sections 15

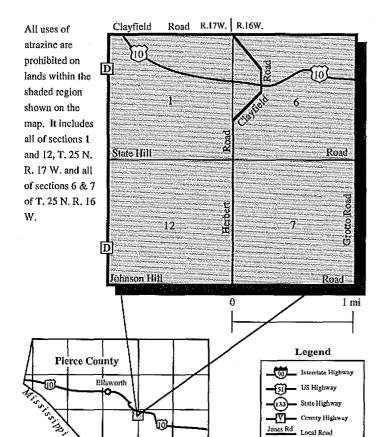


There are 3 atrazine prohibition areas in Outagamie County. PA 93-69-01 also is in Waupaca County. Refer to the detailed map of each area for its specific location.

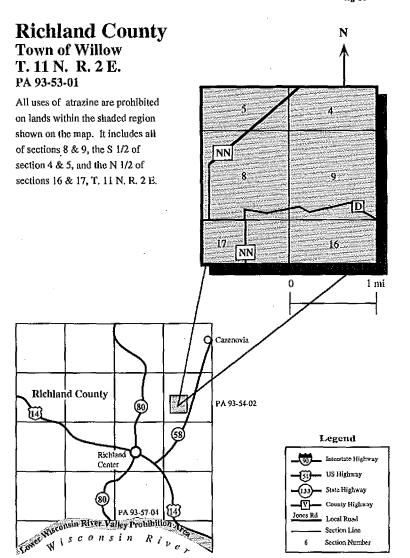
Pierce County Towns of Hartland & Salem T. 25 N. R. 16-17 W. PA 93-48-01



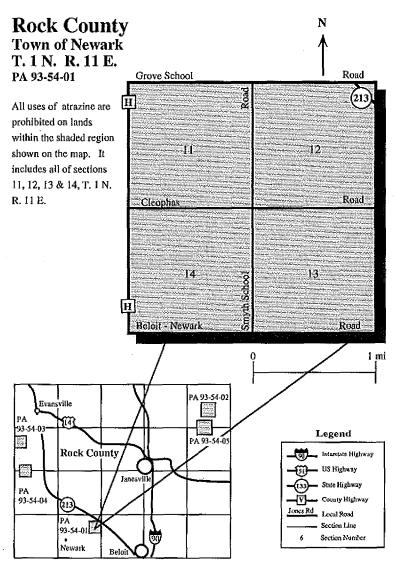
Section Line Section Number



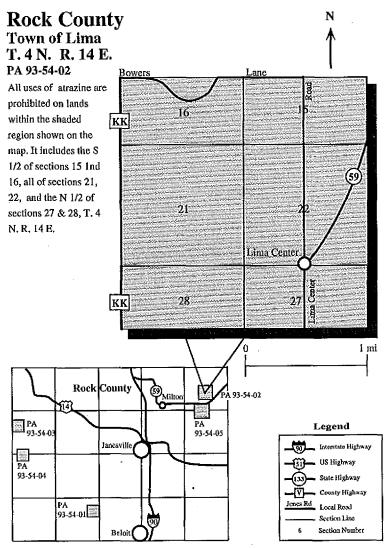
There is only ${\bf 1}$ attazine prohibition area in Pierce County,



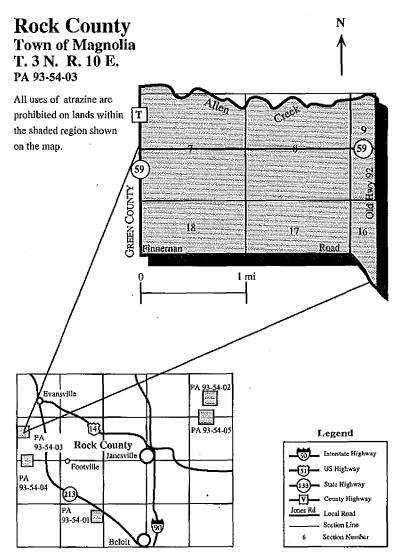
There are 2 atrazine prohibition areas in Richland County, including the Lower Wisconsin River Valley Prohibition Area.



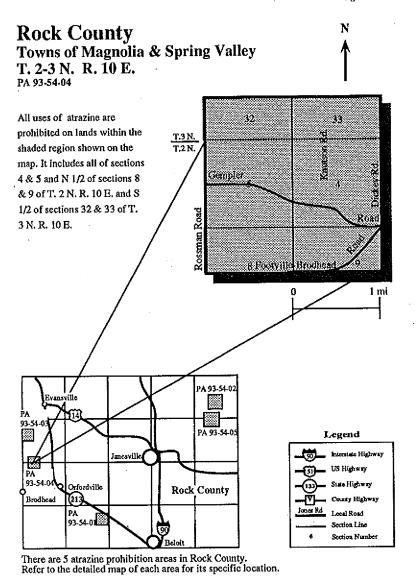
There are 5 atrazine prohibition areas in Rock County. Refer to the detailed map of each area for its specific location.

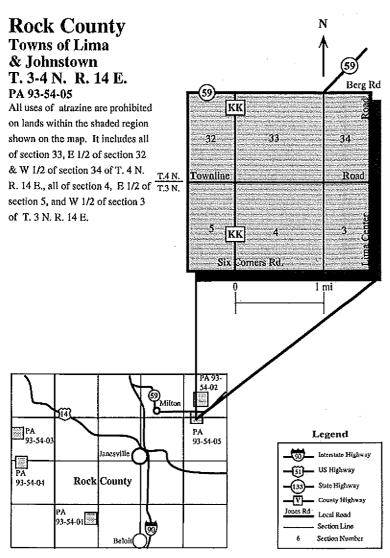


There are 5 atrazine prohibition areas in Rock County. Refer to the detailed map of each area for its specific location.

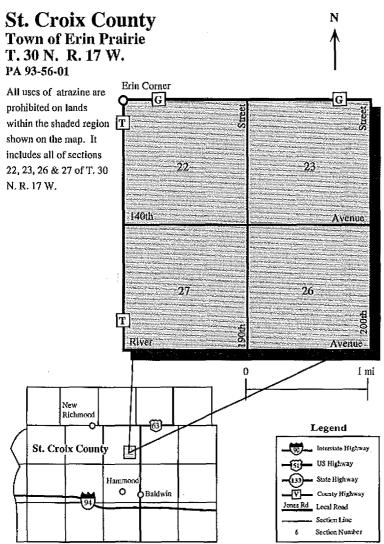


There are 5 atrazine prohibition areas in Rock County. Refer to the detailed map of each area for its specific location.



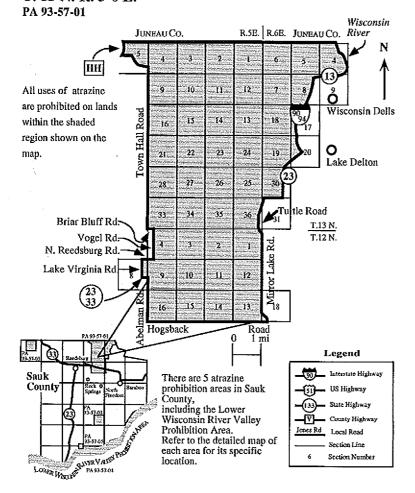


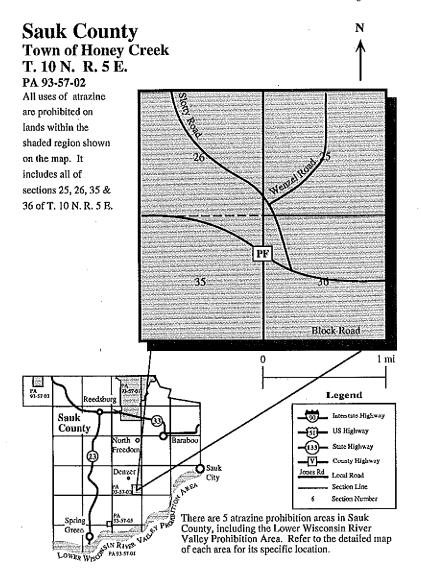
There are 5 atrazine prohibition areas in Rock County. Refer to the detailed map of each area for its specific location.

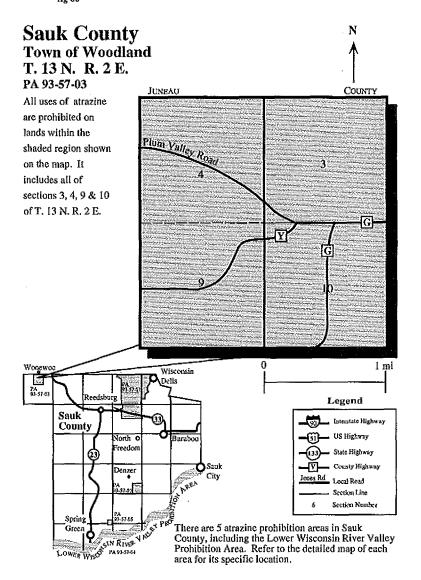


There is only 1 atrazine prohibition area in St. Croix County.

Sauk County Towns of Dellona, Delton & Excelsior T. 12 N. R. 5 E. T. 13 N. R. 5-6 E.



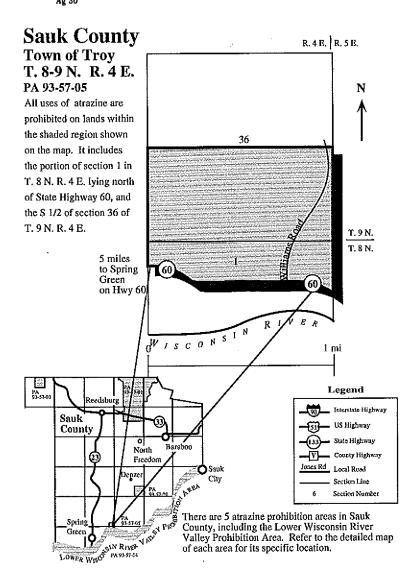




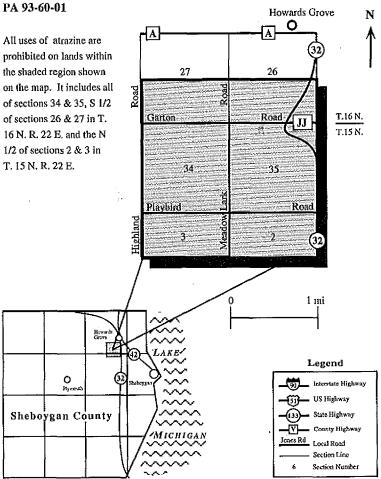
AGRICULTURE, TRADE & CONSUMER PROTECTION 212-39 $_{\mbox{\scriptsize Ag}}^{\mbox{\scriptsize 212-39}}$

Lower Wisconsin River Valley Atrazine Prohibition Area PA 93-57-04

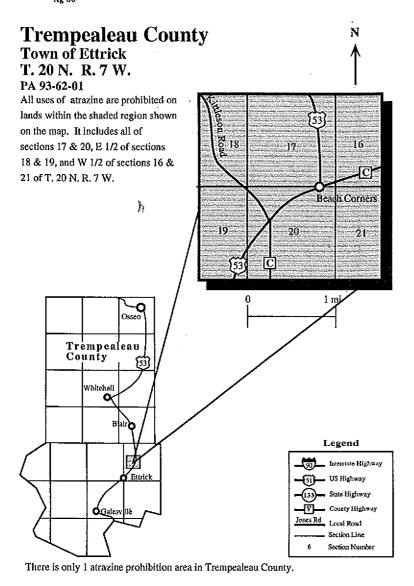
"Lower Wisconsin river valley" means the river terraces and flood plain on either side of the Wisconsin river, downstream of the state highway 60 bridge at Prairie du Sac and upstream of the confluence of the Wisconsin and Mississippi rivers.



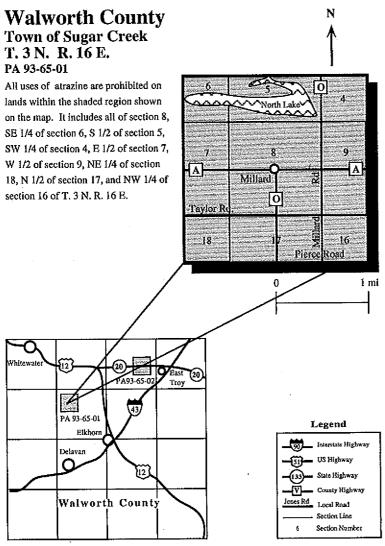
Sheboygan County Towns of Sheboygan Falls & Herman T. 15-16 N. R. 22 E.



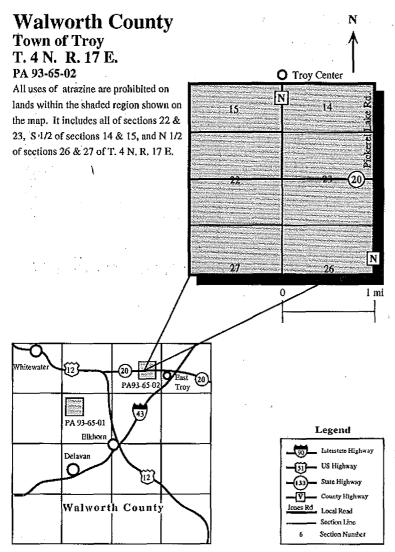
There is only 1 atrazine prohibition area in Sheboygan County.



AGRICULTURE, TRADE & CONSUMER PROTECTION 212-43 $_{\mbox{\scriptsize Ag}}$ 30

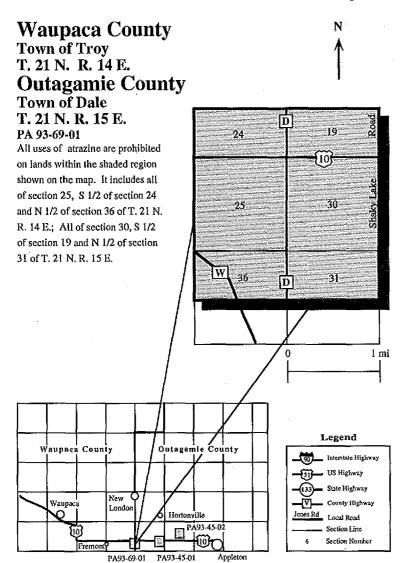


There are 2 atrazine prohibition areas in Walworth County. Refer to the detailed map of each area for its specific location.

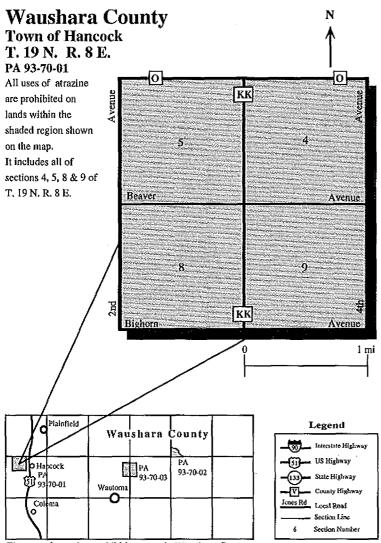


There are 2 atrazine prohibition areas in Walworth County. Refer to the detailed map of each area for its specific location.

AGRICULTURE, TRADE & CONSUMER PROTECTION 212-45 $_{\mbox{\scriptsize Ag}}^{\mbox{\scriptsize 212-45}}$



There is only 1 atrazine prohibition area in Waupaca County. A portion of it also is in Outagamie County.



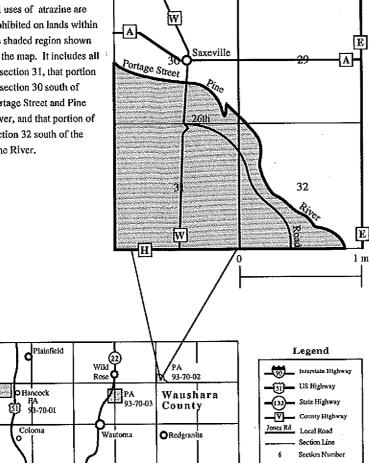
There are 3 atrazine prohibition areas in Waushara County. Refer to the detailed map of each area for its specific location.

AGRICULTURE, TRADE & CONSUMER PROTECTION 212-47 $_{\mbox{\scriptsize Ag}}$ 30

Waushara County Town of Saxeville T. 20 N. R. 12 E.

PA 93-70-02

All uses of atrazine are prohibited on lands within the shaded region shown on the map. It includes all of section 31, that portion of section 30 south of Portage Street and Pine River, and that portion of section 32 south of the Pine River.



There are 3 atrazine prohibition areas in Waushara County. Refer to the detailed map of each area for its specific location.

Waushara County Towns of Mount Morris & Wautoma T. 19 N. R. 10-11 E. PA 93-70-03 R. 10 E. R. 11 E. All uses of atrazine are prohibited on lands within the shaded region shown on the map. It includes all of sections 12 & 13 of T. 19 N. R. 10 E. and all of sections 7 & 18 of T. 19 N, R, 11 E, Court Bighom Bighom Plainfield Legend Wild Rose PA 93-70-02 US Highway Hancock 51 PA 93 70-01 State Highway County Highway Local Read ORedgranite.

Section Line Section Number

AGRICULTURE, TRADE & CONSUMER PROTECTION 212-49 $_{\mbox{\scriptsize Ag}}$ 30

